PB86-910409



NATIONAL TRANSPORTATION SAFETY BOARD

WASHINGTON, D.C. 20594

AIRCRAFT ACCIDENT REPORT

HENSON AIRLINES FLIGHT 1517 BEECH B99, N339HA GROTTOES, VIRGINIA SEPTEMBER 23, 1985

NTSB/AAR-86/07

UNITED STATES GOVERNMENT

TECHNICAL	REPORT	DOCUMENTATION	PAGE

1. Report No. NTSB/AAR-85/07	2.Sovernment Accession No. PB86-910409	3.Recipient's Catalog No.
 Title and Subtitle Aircraft Accident Report—Henson Airlines Beech B99, N339HA, Grottoes, Virginia, September 23, 1985 		5.Report Date September 30, 1986
		6.Performing Organization Code
7. Author(s)		8.Performing Organization Report No.
9. Performing Organizat		10.Work Unit No. 4454
National Transportation Safety Board Bureau of Accident Investigation Washington, D.C. 20594		11.Contract or Grant No.
		13.Type of Report and Period Covered
12. Sponsoring Agency Na	me and Address	Aircraft Accident Report September 23, 1985
NATIONAL TRANSPORT	TATION SAFETY BOARD	
Wasnington, D. C.	20594	14.Sponsoring Agency Code
15.Supplementary Notes		
16.Abstract		

Henson Airlines Flight 1517, a Beech B99, was cleared for an instrument approach to the Shenandoah Valley Airport, Weyers Cave, Virginia, at 0959 on September 23, 1985, after a routine flight from Baltimore-Washington International Airport, Baltimore, Maryland. Instrument meteorological conditions prevailed at Shenandoah Valley Airport. There were 12 passengers and 2 crewmembers aboard the scheduled domestic passenger flight operating under 14 CFR 135. Radar service was terminated at 1003. The crew of flight 1517 subsequently contacted the Henson station agent and Shenandoah UNICOM. The last recorded radar return was at 1011, at which time the airplane was east of the localizer course at 2,700 feet mean sea level and on a magnetic track of about 075°. At 1014 the pilot said, "... we're showin a little west of course ... " and at 1015 he asked if he was east of course. At 1017, the controller suggested a missed approach if the airplane was not established on the localizer course. There was no response from the crew of flight 1517 whose last recorded transmission was at 1016.

The wreckage of flight 1517 was located about 1842 approximately 6 miles east of the airport. Both crewmembers and all 12 passengers were fatally injured.

17.Key words Beech 99; proced glideslope; ILS; nonstandard missed approach; interphone FAA surveillance: training; o limited experience; high nois events; uncertain of position prescribed altitudes	VHF navigation radios; system; rapid turnover; commuter air carrier; se level; significant life ; failure to maintain	18.Distribution Statement This document is available to the public through the National Technical Information Service, Springfield, Virginia 22161	
19.Security Classification	20.Security Classification	21.No. of Pages	22.Price
(of this report) UNCLASSIFIED	(of this page) UNCLASSIFIED	86	

NTSB Form 1765.2 (Rev. 9/74)

· · ·		CAL REPORT DOCUMENTATION PAGE
Report No. NTSB/AAR-86/07	2.Government Accession No. PB86-910409	3.Recipient's Catalog No.
. Title and Subtitle Aircraft Accident Report-Henson Airlines Beech B99,		5.Report Date September 30, 1986
N339HA, Grottoes, Virginia	6.Performing Organization Code	
Author(s)		8.Performing Organization
		Report No.
Performing Organization	n Name and Address	10.Work Unit No. 4454
National Transportation Safety Board Burean of Accident Investigation		11.Contract or Grant No.
Washington, D.C. 20594	-	13.Type of Report and Period Covered
2. Sponsoring Agency Name	and Address	Aircraft Accident Report September 23, 1985
NATIONAL TRANSPORTAT	FION SAFETY BOARD	
Washington, D. C. 20	0594	14. Sponsoring Agency Code
5.Supplementary Notes		
approach to the Shen September 23, 1985, af Airport, Baitimore, Ma Shenandoah Valley Airport scheduled domestic pass	andoah Valley Airport, Weyer Iter a routine flight from Bal aryland. Instrument meteorol ort. There were 12 passengers senger flight operating under 1	was cleared for an instrument s Cave, Virginia, at 0959 on timore-Washington International logical conditions prevailed at and 2 crewmembers aboard the 4 CFR 135. Radar service was
Henson Airii approach to the Shen September 23, 1985, af Airport, Baitimore, Ma Shenandoah Valley Airpo scheduled domestic pass terminated at 1003. The agent and Shenandoah U time the airplane was en magnetic track of about course " and at 101 suggested a missed appr There was no response fu at 1016.	andoah Valley Airport, Weyer fter a routine flight from Bal aryland. Instrument meteorol ort. There were 12 passengers senger flight operating under 1 he crew of flight 1517 subsequen JNICOM. The last recorded rad ast of the localizer course at 2, t 075°. At 1014 the pilot said, " 15 he asked if he was east of a roach if the airplane was not est rom the crew of flight 1517 who	s Cave, Virginia, at 0959 on timore-Washington International logical conditions prevailed at and 2 crewmembers aboard the 4 CFR 135. Radar service was thy contacted the Henson station har return was at 1011, at which 700 feet mean sea level and on a we're showin a little west of course. At 1017, the controller ablished on the localizer course. se last recorded transmission was bout 1842 approximately 6 miles
Henson Airii approach to the Shen September 23, 1985, af Airport, Baitimore, Ma Shenandoah Valley Airpo scheduled domestic pass terminated at 1003. The agent and Shenandoah U time the airplane was en magnetic track of about course " and at 101 suggested a missed appr There was no response fu at 1016.	andoah Valley Airport, Weyer fter a routine flight from Bal aryland. Instrument meteorol ort. There were 12 passengers senger flight operating under 1 he crew of flight 1517 subsequen INICOM. The last recorded rad ast of the localizer course at 2, t 075°. At 1014 the pilot said, " 15 he asked if he was east of a roach if the airplane was not est rom the crew of flight 1517 who the of flight 1517 was located at	s Cave, Virginia, at 0959 on itimore-Washington International logical conditions prevailed at and 2 crewmembers aboard the 4 CFR 135. Radar service was thy contacted the Henson station har return was at 1011, at which 700 feet mean sea level and on a we're showin a little west of course. At 1017, the controller ablished on the localizer course. se last recorded transmission was bout 1842 approximately 6 miles gers were fatally injured.
Henson Airii approach to the Shen September 23, 1985, af Airport, Baltimore, Ma Shenandoah Valley Airpo scheduled domestic pass terminated at 1003. The agent and Shenandoah U time the airplane was en magnetic track of about course " and at 101 suggested a missed appr There was no response for at 1016. The wreckag east of the airport. Both 7. Key Words Beech 99; pro- glideslope; ILS; nonstand missed approach; interph	andoah Valley Airport, Weyer fter a routine flight from Bal aryland. Instrument meteorol ort. There were 12 passengers senger flight operating under 1 he crew of flight 1517 subsequen JNICOM. The last recorded rad ast of the localizer course at 2, t 075°. At 1014 the pilot said, " 15 he asked if he was east of to oach if the airplane was not est rom the crew of flight 1517 who is of flight 1517 was located at h crewmembers and all 12 passent becdure turn; localizer; lard VHF navigation radios; ione system; rapid turnover;	s Cave, Virginia, at 0959 on timore-Washington International logical conditions prevailed at and 2 crewmembers aboard the 4 CFR 135. Radar service was thy contacted the Henson station har return was at 1011, at which 700 feet mean see level and on a we're showin a little west of course. At 1017, the controller ablished on the localizer course- se last recorded transmission was bout 1842 approximately 6 miles gers were fatally injured. 18.Distribution Statement This document is available to the public through the
Henson Airii approach to the Shen September 23, 1985, af Airport, Baitimore, Ma Shenandoah Valley Airpo scheduled domestic pass terminated at 1003. The agent and Shenandoah U time the airplane was en magnetic track of about course " and at 101 suggested a missed appr There was no response for at 1016. The wreckag east of the airport. Both 7.Key Words Beech 99; pro- glideslope; ILS; nonstand missed approach; interph FAA surveillance; trainin limited experience; high events; uncertain of positi	andoah Valley Airport, Weyer fter a routine flight from Bal aryland. Instrument meteorol ort. There were 12 passengers senger flight operating under 1 he crew of flight 1517 subsequen JNICOM. The last recorded rad ast of the localizer course at 2, t 075°. At 1014 the pilot said, " 15 he asked if he was east of a roach if the airplane was not est from the crew of flight 1517 who be of flight 1517 was located at he crewmembers and all 12 passent becedure turn; localizer; lard VHF navigation radios; one system; rapid turnover; he; commuter air carrier; noise level; significant life tion; failure to maintain	s Cave, Virginia, at 0959 on timore-Washington International logical conditions prevailed at and 2 crewmembers aboard the 4 CFR 135. Radar service was thy contacted the Henson station har return was at 1011, at which 700 feet mean see level and on a we're showin a little west of course. At 1017, the controller tablished on the localizer course. se last recorded transmission was bout 1842 approximately 6 miles gers were fatally injured. 18.Distribution Statement This document is available to the public through the National Technical Information Service, Springfield, Virginia 22161
Henson Airii approach to the Shen September 23, 1985, af Airport, Baitimore, Ma Shenandoah Valley Airpo scheduled domestic pass terminated at 1003. The agent and Shenandoah U time the airplane was en magnetic track of about course " and at 101 suggested a missed appr There was no response for at 1016. The wreckag east of the airport. Both 7. Key Words Beech 99; pro- glideslope; ILS; nonstand missed approach; interp? FAA surveillance; trainin limited experience; high	andoah Valley Airport, Weyer fter a routine flight from Bal aryland. Instrument meteorol ort. There were 12 passengers senger flight operating under 1 he crew of flight 1517 subsequen JNICOM. The last recorded rad ast of the localizer course at 2, t 075°. At 1014 the pilot said, " 15 he asked if he was east of a roach if the airplane was not est rom the crew of flight 1517 who the of flight 1517 was located al h crewmembers and all 12 passen bedure turn; localizer; lard VHF navigation radios; one system; rapid turnover; hg; commuter air carrier; noise level; significant life tion; failure to maintain	s Cave, Virginia, at 0959 on timore-Washington International logical conditions prevailed at and 2 crewmembers aboard the 4 CFR 135. Radar service was thy contacted the Henson station har return was at 1011, at which 700 feet mean see level and on a we're showin a little west of course. At 1017, the controller tablished on the localizer course. se last recorded transmission was bout 1842 approximately 6 miles gers were fatally injured. 18.Distribution Statement This document is available to the public through the National Technical Information Service, Springfield, Virginia 22161

.



4

The National Transportation Safety Board determines that the probable cause of this accident was a navigational error by the flighterew resulting from their use of the incorrect navigational facility and their failure to adequately monitor the flight instruments. Factors which contributed to the flightcrew's errors were: the nonstandardized navigational radio systems installed in the airline's Beech 99 fleet; intranonstandardized navigational radio systems installed in the airline's beech 99 fleet; intranockpit communications difficulties associated with high ambient noise levels in the airplane; inadequate training of the pilots by the airline; the first officer's limited multiengine and instrument flying experience; the pilots' limited experience in their positions in the Beech 99; and stress-inducing events in the lives of the pilots. Also contributing to the accident was the inadequate surveillance of the airline by the Federal Aviation Administration which failed to detect the deficiencies which led to the accident.







CONTENTS

	Synopsis	1
1.	FACTUAL INFORMATION	1
I.?	History of the Flight	<u>1</u>
1.2	Injuries to Persons	6
15	Damage to Aircraft	6
14	Other Damage	6
1.5	Personnel Information	6
1.6	Aircraft Information	9
i.7	Meteorological Information	9
1.8	Aids to Navigation	-
1.9	Communications	11
1.10	Aerodrome Information	11
1.11	Flight Recorders	11
1.12	Wreckage and Impact Information	22
1.13	Medical and Pathological Information	13
1.14	Fire	13
1.15	Survival Aspects	13
1.16	Tests and Research	14
1.16.1	Navigation Receivers	,14
1.16.2	Airplane Clock	.17
1.16.3	Power Batter	17
1.17	Other Information	18
1.17.1	Henson Hiring and Training Data	18
1.17.2	Noise Levels in the Beech 98	20
1.17.3	Henson's Approach Procedures	21
1.17.4	Flight Check of 110.5 MH7. a? SHD	22
1.17.5	Flight Demonstration of Montabello VOD 845° Dedial	$\frac{22}{22}$
1.17.6	Flight Demonstration of Montabello VOR 045° Redial FAA Surveillance	23
1.17.7	Relationships Between Filot Error and Stressful Life Events	
		24
1.17.8	Emergency Guidelines	24
2.		25
21	General	25
2.2	Airplane and Powerplants	
23	Systems and VHF Navigational Radios	25
2 🔒	Airplane Clock and Captain's Watch	27
25	Meteorol	27
2.6	Misinterpretation or Malfunction of Altimeters	29
2.7	A Traffic Control and Airways Facilities	30
2.3	Montebello VOF-045° Radial Theory	31
29	Operational and Human Performance Elements	.36
2.9.1	Flighterew Experience and Qualifications	36
292	Flightcrew Training	37
2.9.3	Stressful Events in the Lives of the Crew	40
2.9.4	rdination	43
2.10	Summary of the Navigational Error	45
2.11	FAA Surveillance	I
2.12	Survival Factors	47
2.13	Cockpit soice Recorder and Flight Data Recorder	.48
2.14	Ground Proximity Warning System	. 49





CONTENTS (continued)

9	CONCLUSIO	50
31	Findings	50 50
3.2	Probable Cause	54
4 .	RECOMMENDATIONS	54
5.	APPENDIXES	61
	Appendix A-Investigation end Hearing	61
	Appendix BPersonnel Information	62
	Appendix CAircraft Information	
	Appendix DATC Transcript	
	Appendix E-Wreckage Diagrams	69
	Appendix F—Weather Information	.71
	Appendix G—Aerodrome Information	.72
	Appendix K—Excerpts 14 CFR 61 and 135 Appendix INTSB Recommendations Resulting from	73
	Commuter Accidents	.80



ŧ

NATIONAL TRANSPORTATION SAFETY BOARD WASHINGTON, D.C. 20594

AIRCRAFT ACCIDENT REPORT

Adopted: September 30, 1986

HENSON AIRLINES PLIGHT 1517 BEECH B99, N. 9HA GROTTOES, VIRGINIA SEPTEMBER 23, 1985

SYNOPSIS

Henson Airlines Flight 1517, a Beech B99, was cleared for an instrument approach to the Shenendoah Valley Airport, Weyers Cave, Virginia, at 0959 on September 23, 1985, after a routine flight from Baltimore-Washington International Airport, Baltimore, Maryland. Instrument meteorological conditions prevailed et Shenendoah Valley Airport. There were 12 passengers and 2 crewmembers aboard the scheduled domestic passenger flight operating under 14 CFR 135. Radar service was terminated at 1003. The crew of flight 1517 subsequently contacted the Henson station agent and Shenandoah UNICOM. The last recorded radar return was at 1011, at which time, the airplane was east of the localizer course at 2,700 feet mean sea level and on a magnetic track of about 975°. At 1014 the pilot said, "...we're showin a little west of course..." and at 1015 he asked if he was east of course. At 1017, the controller suggested a missed approach if the airplane was not established on the localizer course. There was no response from the crew of flight 1517 whose lest recorded transmission was at 1016.

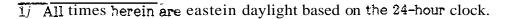
The wreckage of flight 1517 wes located about 1842 approximately 6 miles east of the airport. Both crewmembers and all 12 passengers were fatally injured.

The National Transportation Safety Board determines that the probable cause of this accident was a navigational error by the flightcrew resulting from their use of the incorrect navigational facility and their failure to adequately monitor the flight instruments. Factors which contributed to the flightcrew's errors were: the nonstandardized navigational radio systems installed in the airline's Beech 99 fleet; intraenckpit communications difficulties associated with high ambient noise levels in the airplane; inedequate training of the pilots by the airline; the first officer's limited multiengine and instrument flying experience; the pilots' limited experience in their positions in the Beech 99; and stress-inducing events in the lives of the pilots. Also combuting to the accident was the inadequate surveillance of the airline by the Federal Aviation Administration which failed to detect the deficiencies which led to the accident.

1 FACTUAL INFORMATION

1.1 History of Flight

Henson Airlines (Piedmont Regional) Flight 1517, a Beech 599, N339HA, wes cleared for takeoff from Baltimore-Washington International Airport (BWI) at 0922 e.d.t. 1/ on September 23, 1985. Two crewmembers and 12 passengers were aboard the scheduled domestic passenger flight (commuter) operating under 14 CFR 135.







The computer stored instrument flight rules (IFR) plan for flight 1517 was: BWI, Victor Airway 214, Martinsburg, West Virginia (MRB) VORTAC, 2/ direct to the Linden, Virginia (LDN) VORTAC, direct to Shenandoah Valley Airport (SHD), at a requested cruising altitude of 6,000 feet above mean sea level (m.s.l.). 3/ (See figure 1.)

The crew had reported for duty about 0515 and had flown from the Washington County Regional Airport, Hagerstown, Maryland (HGR) to BWI, from BWI to HGR, and from HGR to BWL Weather information, which was provided by Eastern Airlines from National Weather Service (NWS) sources, was available to the crew at Henson's Hagerstown office. A more detailed weather briefing could have been obtained from Hencon's flight control center in Salisbury, Maryland, but the crew did not call for additional weather information.

Air traffic control (ATC) handling of flight 1517 was routine. (See appendix D.) All transmissions from the airpiane were made by the captain. The approach clearance to SHD was issued at 0959:14, end radar service was terminated at 1003:25. (See figure 2.) About 1005, the flighterew made an in-range call $\frac{4}{t}$ to Henson's SHD station agent to report the number of passengers aboard and to request 100 gallons of fuel. Shortly thereafter, the flighterew called the SHD UNICOM $\frac{5}{t}$ on 123.0 MHz, the Common Traffic Advisory Frequency (CTAF), to request weather and traffic information. The UNICOM operator transmitted the 0945 weather observation and advised that there was no reported traffic. About 1011, flight 1517 crossed the localizer for runway 4 eastbound on a magnetic track of about 075°. (See figure 3.) The last recorded radar return was at 1011:55 when the airplane was at 2,700 fee.

At 1014:18, after the airplane had descended below the area of radar coverage, the Gordonsville Low Altitude Sector Radar Controller (R31) asked flight 1517 to ". __say your position," and at 1014.19 the captein replied, "ah we were gonna ask you we're showin a little west of course the inbound come here" and at 1014:25, ". . . we're turn inbound now. __." 6/ Later, the controller said that he ". __could not see him [flight 1517] on the radar at that time." He stated that he would have expected a Beech 99 to land at EHD about 7 to 9 minutes after he terminated radar service at 1003:25. At 1014:26, the captain acknowledged an instruction to report passing STAUT, the locator a the outer marker (LOM). At 1015:55, the pilot inquired whether time center controller showed the aircraft east of course. The controller told flight 1517 that radar contact was lost and, at 1017:49, suggested a missed approach if the airplane was not established on the localizer course. There was no response from flight 1517. Repeated attempts to contact the flight were unsuccessful.

At 0945, the weather at the Shenandoah Valley Airport, as reported by Henson's station agent/weather nbserver was: sky--overcast at 1,000 feet above ground level (a.g.l.), visibility--2 miles in fog; temperature--63° F; dewpoint--missing; wind--calm; and altimeter-- 30.20 inHg.

2/ A VORTAC is a combined navigational facility consisting of a very high frequency omnidirectional range and tactical **air** navigation, which provides distance measuring equipment for civilian aircraft.

 Δ All altitudes appearing herein are mean sea level unless otherwise noted.

4/ According to the Henson station agent, the in-range **call is** usually made about 10 minutes before arrival.

5/ UNICOM is a nongovernment communication facility which may provide airport information.

 $\frac{6}{1}$ The original transcript (see appendix D) stated, "...we're turnin inbound now." On January 23, 1985, the ATC group reconvened and agreed that the transmission was, "...we're turn inbound now..."



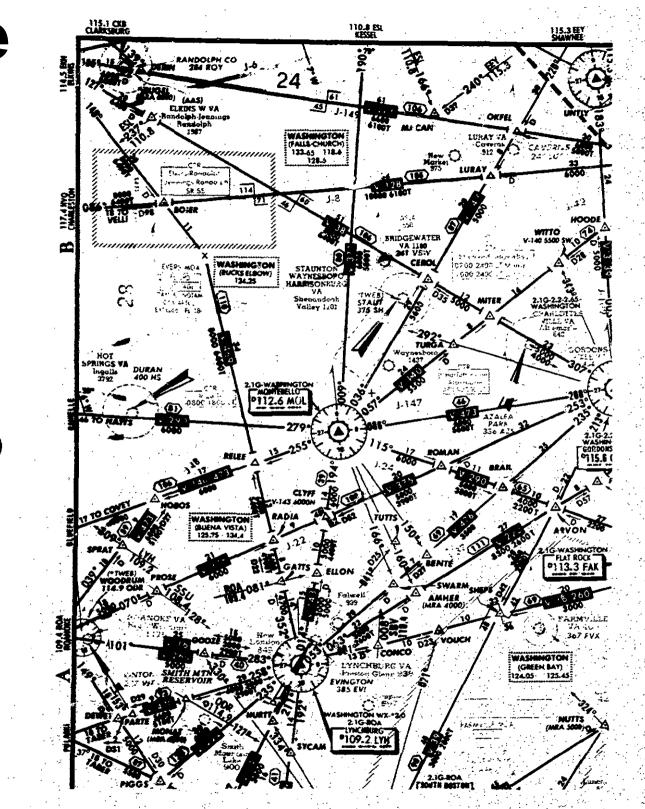


ILLUSTRATION ONLY - NOT TO BE USED FOR NAVIGATIONAL PURPOSES Copyright 1978 Jeppesen Sandersen, Inc. All Rights Reserved.

Figure 1.-En route chart.

-3-

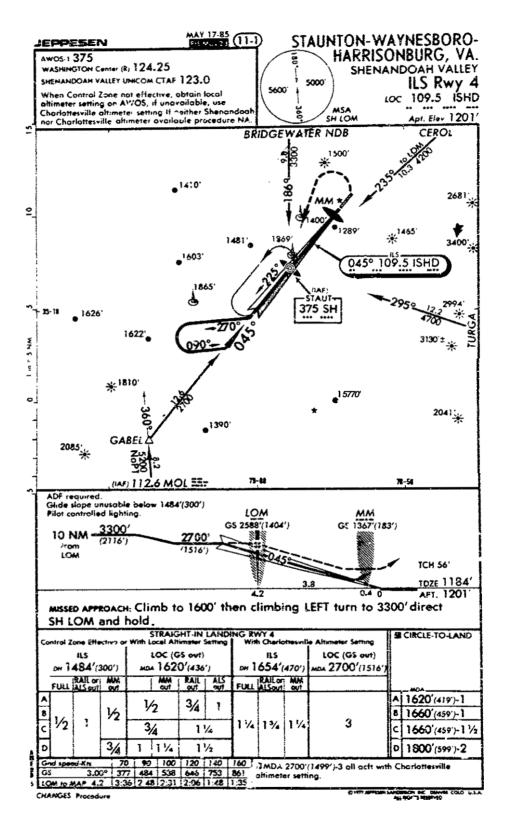
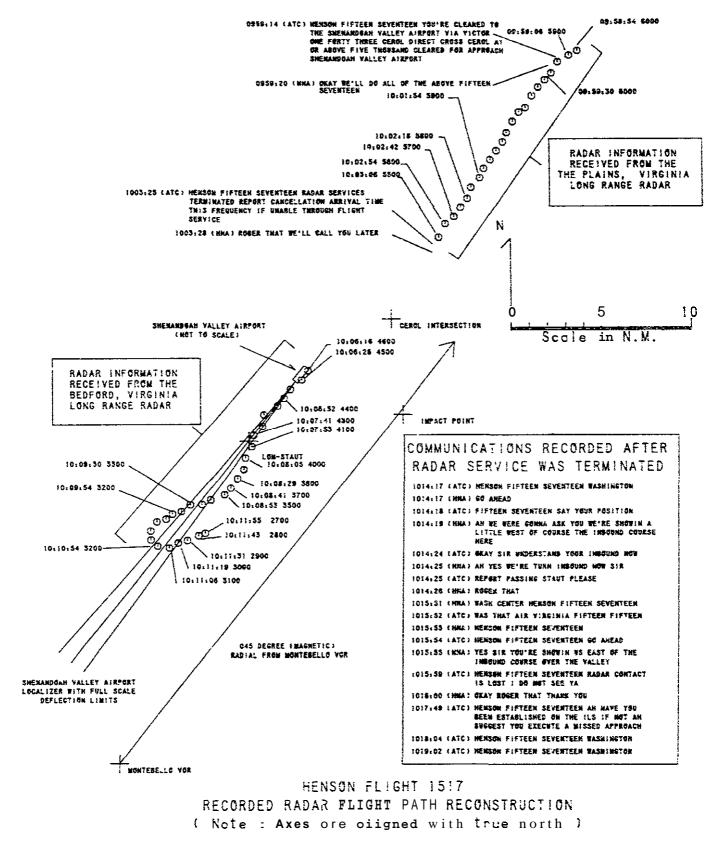


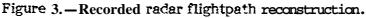
ILLUSTRATION ONLY - NOT TO BE USED FOE BAVIGATIONAL PURPOSES



Figure 2.—Approach chart. (Copyright 1978 Jeppesen Sandersen, Inc. All Rights Reserved.)

-4-





-5-

The airplane failed to reach its destination, and about 1025, a communications search, the Erst step in search and rescue (SAR), was initiated by ATC. The results were negative, and the SAR Canter at Scott Air Force Base, Illinois, was notified of the missing airplane. Fuel exhaustion time for flight 1517 was calculated to ⁺ it 1130. About 1137, SAR authorities were notified that the airplane was p^r lown, and about 1430 ground end air searches were initiated. The air search was and hampered by poor weather in the mountainous terrain. The airplane was located about 1842 by a Civil Air Patrol observer about 6 miles east of the airport. The airplane had struck the southwest face of Hal: Mountain at an elevation of 2,400 feet at 3893'35.70" north latitude and 78°46'37.50" west longitude. It was not possible to determine the exact time of the accident. The captain's watch had stopped at 1022 and the airplane's clock had stopped at 1026.

Due to inaccessible terrain and heavy forest, crash/fire/rescue (CFR) equipment could not be brought into the area. Medical personnel were lowered by helicopter into the crash site, where they found no survivors.

1.2 Injuries to Persons

<u>Injuries</u>	Crew	<u>Passengers</u>	Total
Fatal	2	i 2	14
Serious	0	0	0
Minor/None	0	0	0
Total	$\overline{2}$	$1\overline{2}$	14

B Damage to Aircraft

The airplane was demolished by impact forces and postcrash fire.

14 Other Damage

Ground damage was limited to **trees** and foliage. Tops, limbs, and branches of **trees** were felled by the airplane's passage and by propeller strikes. Cne large oak **tree** was uprooted just before the airplane came to rest.

1.5 Personnel Information

The flightcrew was properly certificated to conduct the flight, met the existing requirements of Federal Aviation regulations (FARs), and complied with company **PLY**. (See appends B.)

The captain attended Embry-Riddle Aeronautical University between September 1977 and July 1980. He attended the Florida Institute of Technology between August 1980 and December 1982. He held a position as corporate pilot for RM. Singer and Associates between June 1981 and May 1383, and was employed as a flight instructor at Frederick Aviation in Frederick, Maryland, between May 1983 and July 1984.

The captain was hired by Henson on July 30, 1984, with a total flight time of 2,413 hours, 442 of which were in multiengine airplanes and 75 of which were in actual instrument conditions. At the time of the accident, his total flying time was 3,447 hours, with 1,382 hours in multiengine airplanes and 301 hours in the Beech 99, about 118 hours of which were as PIC and 158 hours were actual instrument time, 19 of which were in the Beech 99. A first class medical certificate with no limitations or waivers was issued on

April 17, 1985. He completed his first officer training in the SD3-30 (Shorts 330) on September 4, 1984. June 3-9, 1985, he attended Beech 99 transition school and took 3.5 hours of flight training to proficiency (June 6-81, which included 2.6 hours of instrument training; none in instrument meteorological conditions (IMC). He was assigned as a Beech 99 first officer on June 10, 1985. On June 17, 1985, he receiver! left seat authorization, a program in which a candidate for captain flies in the left seat but is not designated as pilot-in-command (PIC). He completed his Beech 99 captain upgrade training on August 16, 1985, in 4.9 hours, 3.5 of which were instrument training; all were in visual conditions. His instructor was unable to remember anything remarkable about the captain's flying skills. Between August 18 and 20, 1985, he received his initial operating experience (IOE), which consisted of 16.2 hours (with 4.6 hours in JMC), and 15 landings. During this time, he conducted four ILS approaches end one VOR approach; two ILS approaches were into SHD. All except one of the instrument approaches were conducted on the first day of his ICE. On August 20, 1985, he was upgraded to captain and e Henson check airman noted in his IOE log that his performance was satisfactory and that his IOE was complete. Additionally, he stated under the comments section, "Recommend a routcheck [sic] within 2 weeks."

The check airman testified under oath that be was unable to remember why he recommended a route check, but recalled that it was something which occurred on the first of the 3 days of IOE. He also testified that he customarily withheld comments until the operational experience was complete. The route check was never performed because e consultation was held with the Director of Airline "raining who testified that, "...it is either you a?e qualified or you ere not qualified. You don't send an individual out to fly passengers and then see if they are qualified." Except for that comment in his IOE log, all of the ceptain's training and proficiency records indicated satisfactory performence and contained no negative comments. The captein conducted six instrument approaches as a captain with Hanson Airlines, all ILS; none were conducted at SHD.

Two days before ?he accident, the captain had innounced his engagement to be married and had proposed a date for the wedding. He was scheduled for his final pilot employment interview with Eastern Airlines in Miar.i, Florida, on the day following the accident, although he had not requested leave and was scheduled to fly for Hensen on that day. The captain had been off duty 2 days before the accident. He had retired a? 2130 the night before the accident end erose about 0330 on the day of the accident.

The first officer held several flying jobs in New York and Florica between April 1980 end July 1985, including charter pilot for land and see airplanes, tcw pilot for gliders, banner tow pilot, jump pilot, and fight instructor.

The first officer was hired by Henson on July 15, 1985, with a toral flight time of 3,200 hours, 154 of which were in multiengine airplanes and 75 of which were in actual instrument conditions. At the time of ?he accident, her total flying time was 3,329 hours, wit? 283 hours in multiengine airplanes, and 119 hours in the Beech 99; 87 hours were actual instrument time, 12 of which were in the Beech 99. She attended Basic Indoctrination July 15-17, 1985, and Beech 99 Initial Training, July 23-20, 1985, followed by 5.2 hours of training to proficiency on August 1-3, 1985, which included 2.6 hours of instrument training; none were in IMC. Her instructor characterized her flying skills as average. Between August 6 and 10, 1985, she received her IOE, which consisted of i3.8 hours. "?raining records show thet 1/2 hour was in IMC. even though the cheek airman noted on the IOE log that **all** flights were in VFR conditions. During her IOE, the first officer made five landings and no instrument approaches. Her check airman could not remember her flying skills specifically and thus concluded that they must have been average. On August 10, 1985, the first officer was assigned as a Beech 99 first officer. Her treining records indicated satisfactory performance with no negative comments. She conducted 23 instrument approaches as a first officer with Henson Airlines, 20 ILS; none were conducted at SHD.

Other Herson line pilots, who had flown with the first officer following completion of her IOE, characterized her abilities as a pilot from "average to good for her experience level" to "always behind the airplane in her instrument flying."

Before being hired, the first officer had submitted two different resumes to Henson. The first was submitted with her initial employment application; tile second was submitted about 6 months before she was hired to update her application. ?%e resumes showed different flying times, and each differed from her Henson employment form. These comparative times follow.

	First Resume	Second Resume	Henson Employment Form
Total	3,224	2,950	3,200
PIC	3,012	2,030	2,000
Instrument	264	160	135 (75 actual)
Multi	550	150	154
Night	350	175	175
Cross Country	1,900	1,050	
Complex	1,850	550	

The first officer shared an apartment in Hagerstown, Maryland, with another Henson employee, who stated that the first officer had some concerns about her health but did **not** want to go to a doctor in Maryland because she could not afford it. The roomma⁺e said that she suggested taking the first officer to an emergency clinic, which would have been paid by Henson's medical coverage, but that the first officer chose to wait until her vacation. Her roommate reported that the first officer had trouble sleeping away from home on overnight layovers.

The first officer had just returned to duty after spending 8 days in Florida where she visited her husband. A Florida physician, who had examined the first officer 5 days before the accident, stated that she hed expressed some concern over irregular menses, a lump in one breast, and soreness in her left shoulder and breast. The physician recommended an over-the-counter pregnancy test, which subsequently proved to be negative, and told her that lumps he found in both breasts were fibrocystic disease and probably not cancerous. No mammogram was performed. The first officer's mother died of cancer at the age of 47. The physician noted that the first officer reported to him that she took birth control pills in accordance with her prescription and that she also rook diethylpropion (a diet drug) to stay awake while flying. The first officer, however, did not report taking either birth control pills, diethylpropion, or any other medication on an August 27, 1985, aviation medical examination form.

The first officer's husband reported that the had taken e substantial pay cut from about \$500 per week as a self-employed charter pilot to \$850 per month which increased to \$1,005 per month as a pilot for Henson. He said that she thought the \$0.85 per hour per diem pay was inadequate.



N339HA, a Beech B99, was certified and maintained in accordance with applicable regulations. (See appendix C.) The airplane was equipped with two Pratt & Whitney Aircraft of Canada, Ltd., PT6A-27 turbopropeller engines and two Hartzell HC-B3TN-3B propellers.

A review of the maintenance and inspection records for N339HA far June 1985 through September 22, 3985, disclosed no repeated discrepancies or component failure trends. The review indicated that corrective actions were accomplished for each of the recorded discrepancies when a problem was found. A review of the phase inspection records for the 6-month period before 'the accident indicated that **all** inspections had been conducted before their specified time intervals. A review of the records concerning the altimeter, the transponder, the automatic direction finder (ADF), the distance measuring equipment (DME) and the heading indicators (directional gyros) indicated that between July 23 and September 23, 1985, there were two recorded discrepancies; the first involved the two transponders and the second involved the ADP. These discrepancies were corrected. All applicable Federal Aviation Administration (FAA) Airworthiness Directives (AD) were complied within their specified time limits. All time/cycle life limited engine and airplane components were replaced within their specified times or cycles.

The airplane was involved in e gear up landing on February 25, 1983, which resulted from the failure of the nose gear to extend due to the rupture of e pressure line to the nose gear actuator. It was repaired in accordance with standard procedures and was returned to service.

The logbooks for the airplane noted that 2 weeks before the accident the first officer's **ILS** localizer indicated a full left deflection when the airplane was on course with a normal glideslope indication. The unit was functionally tested and no irregularities were revealed. Following a 2-day interval with no problems noted, a scheduled avionics third phase inspection was **completed** and again, no irregularities were noted. The airplane flew for **11** days **before** the accident with no pilot reports of **ILS** problems.

1.7 Meteorological Information

SHD is served by a supplementary aviation weather reporting staticn (SAWRS) and an automatic weather observing system (AWOS). Surface weather observations are made by Henson employees who hold certificates issued by the National Weather Service (NWS). The weather reporting station is located in the main terminal building. The following surface weather observations were made on September 23, 1985:

0845—Record: estimated ceiling—2,000 feet overcast; visibility— 2 miles, fog, haze; temperature—63° F; winds—calm; altimeter setting— 30.19 inHg.

0945-Record: estimated **ceiling-1,000** feet overcast; visibility--2 miles, fog; temperature-63° F, winds-calm, altimeter setting-30.20 inHg.



reported at the Hagerstown Airport et 0515 on the day of the accident.

The first officer had retired at 2130 the night before the accident and



1045--Record: estimated ceiling--1,000 feet overcast; visibility--2 miles, fog; temperature--66° F, winds--calm, altimeter setting--30.20 inHg.

The NWS Area Forecast for the northeast issued on September 23, 1985, at 0840 Greenwich mean time (G.m.t.) and valid until September 23, 1985, at 2100 G.m.t. contained the following information pertinent to the geographical area in which the accident occurred:

- **A.** Flight Preceutions--IFR, mountains obscured, thunderstorms.
- B. Cellings--1,000 to 2,000 feet broken variable to overcast; visibility--3 to 5 miles in fog, occasional ceilings below 1,000 feet overcast and visibility below 3 miles. Mountains occasionally obscured.

Between 1005 and 1010, the station agent went outside the main terminal building to the ramp area to wait for flight 1517, based on his anticipation that it would arrive about 10 minutes after the in-range call. He said that the weather had not changed from his 0945 observation.

There were no NWS AIRMETS, SIGMETS, or convective SIGMETS <u>7</u>, and no Air Route Traffic Control Center (ARTCC) Weather Advisories or Meteorological Impact Statements, issued by the ARTCC weather service unit meteorologist at the Washington ARTCC, were in effect at the time in the geographical area of the accident. NWS weather radar data for 0930 and 1030, obtained from the weather radar site at Patuxent River, Maryland, indicated that there were no weather echoes in the area of SHD. Upper winds between 2,000 and 4,000 feet varied from 110° to 291° at 9 to 10 knots.

The pilot of a Beech 58 Baron held at STAUT, the locator at the outer marker, for approximately 40 minutes before lending about 1100. He made the following observations concerning the weather he had encountered: no turbulence, no icing, some drizzle during the approach, no wind shear, cloud tops about 5,000 feet, cloud bases ragged at approximately 500 feet a.g.l., and visibility below the clouds 3/4 mile. He stated that he obtained temperature and wind information from AWOS but that he did not remember what it was.

The pilot of a Gulfstream American AA5B Tiger landed at SHD about 1110 and made the following observations concerning the weather he had encountered: smooth flight to occasional light chop, no ic ng, light to no drizzle, wind light, cloud tops 3,000 to 4,000 feet, cloud bases ragged at 500 feet to 700 feet a.g.l., and visibility below the clouds 1 1/2 to 2 miles. (See appendix F.)

1.8 Aids to Navigation

SHD is served by two standard instrument approach procedures (SIAP): an ILS approach to runway 4 (ILS RWY 4) and a nondirectional beacon approach to runway 4 (NDB RWY 4) At the time of the accident, the ILS RWY 4 approach, amendment No. 5, was in use. (See figure 2.) A localizer was installed in 1969, and a glideslope was added



⁷*i* AIRMET--an advisory concerning weather of less severity than SIGMETS; SIGMET--significant meteorological information; and convective SIGMET--a weather advisory concerning convective weather.

to the system in 1974. The current ILS system was modified and recommissioned by an FAA flight inspection on September 9, 1984. It is monitored by a fixed base operator (FBO) by means of an FAA installed and maintained monitor system as specified In FAA Order 6750.16B. FBO personnel stated that the ILS monitor did not alarm on the morning of the accident. Also, the Henson station manager confirmed that time Henson monitor did not alarm on the day of the accident. A ground check of all components was conducted about 1855; all components were found to be operating within prescribed limits at that time.

The reports of flight inspections of the SHD ILS (I-SHD), including the compass locator at the cuter marker (NDB) conducted between September 9, 1984, and September 10, 1985, were reviewed by the Safety Board. The system was found to be operating within prescribed limits at the times of all flight checks. A flight inspection was conducted about 1925 on September 23, 1955, and the system, including the localizer, glideslope, and the compass locator, was found to be operating within specifications.

The pilot of the Beech 58 Baron noted that the quality of reception of the outer compass locator/marker was suitable for navigation, that the localizer was satisfactory, and that the glideslope was stable. He stated that he had made a coupled approach and considered it to be "very stable." The pilot of the Gulfstream American AA5B Tiger reported that the NDB and the ILS could be identified normally, and that the Localizer and glideslope needles in his aircraft were "very solid and free of any fluctuations."

Washington Automated Plight Service Station (AFSS) personnel stated that the Montebello (MOL) VOR/DME monitor indicated that the system was normal at the time of the accident and that no alarms were observed. Following the accident, the FAA conducted a flight inspection of MOL on September 23 and 24, 1985, and the facility was found to be operating within prescribed limits. A ground inspection of the VOR/DME and the Remote Communications Outlet (RCO) was completed on September 23, 1985, and all were found to be operating within prescribed limits. Additionally, a flight inspection was conducted on the Washington ARTCC radar, the transponder, end Very High Frequency (VHF) communications frequencies on September 23 and 24, 1985. All facilities were found to be operating within prescribed limits. There were no Notices Po Airmen (NOTAMS) in effect for SAD at the time of the accident.

1.9 Communications

There were no known communications difficulties.

1.10 Aerodrome Information

The Shenandoah Valley Airport is located in Weyers Cave, Virginia, ant! serves the communities of Staunton, Waynesboro, and Harrisonburg, Virginia. Its geographic coordinates are 38°15'48" north and 78°53'48" west. It is a noncontrolled airport and is served by UNICOM. Scheduled sir carrier service is accommodated under 14 CFR 135. The airport is certified under 14 CFR 139 with a limited crash/fire/rescue (CFR) index. <u>8</u>/ (See apperdix G.)

1.11 Flight Recorders

The airplane was not equipped with a cockpit voice recorder (CVR) or a flight data recorder (FDR), and neither was required by Federal regulations.

E/ A limited CFR index means that CFR Equipment may or may not be available.





1.12 Wreckage and Impact Information

The onsite examination of the wreckage revealed no evidence to suggest that the structural integrity of the airplane had been compromised before its initial in-flight collision with the trees. All damage and separations were the result of the airplane's passage through the heavily wooded area, the subsequent ground impact, and the postcrash fire.

The airplane struck the first tree at **31** feet **a.g.l.** This tree was located about 100 feet northeast of a very steep drop in the terrain. The airplane continued ⁺• travel in e northeasterly direction (045° magnetic). Damage to fallen tree tops, limbs, and branches indicated that the airplane was in a wings level, fuselage level attitude. Propeller slash marks on the fallen tree limbs were identified on both sides of the tree swath centerline. The tree swath was initially 40 feet wide and narrowed down to about 18 feet just before ground impact. There was no appreciable descent angle until just before ground impact. A 40-foot ground scar was noted with two deeper impressions located 12 feet apart. The ground scar terminated at the foot of an uprooted oak tree which was estimated to **be** about 50 feet high and about 2 feet in diameter, The cockpit/cabin area of the airplane came to rest northeast of the base of the uprooted tree. Both engines and propellers were located northeast of the tree base with the No. 1 (left) powerplant on the left side and the No. 2 (right) powerplant on the right side. "here was no fire damage to any of the structures which separated before the ground scar. (See appendix E.)

The fuselage of the airplane, from the nose aft to the lower empennage structure, was demolished. The emergency locator transmitter (ELT), which had failed to ectivate, was heavily damaged by fire, crushed, and deformed. The antenna lead had separated.

A section of the aft tail cone and the right horizontal stabilizer, with elevator attached, was found near the beginning of the ground scar. The left horizontal stabilizer, complete with a section of the elevator attached, was located to the left and northeast of the initial ground strike. The complete rudder, with trim tab attached, had separated from the vertical stabilizer and was located southwest and to ?he right of the uprooted tree.

The left wing section, outboard of the engine nacelle, had been fragmented as the airplane cut through the trees. Pieces of the leading edge skin, **spar** structure, wing tip, aileron, and trim tab were distributed *along* the wreckage path to time left of ?he tree swath centerline and before the beginning of the ground scar. The inboard and outboard flap sections were found near the uprooted tree. The No. 1 engine had separated from the nacelle and came to rest to the left and northeast of the uprooted tree, about 15 feet forward of the left propeller.

The right wing section outboard of the engine nacelle separated as a unit and was located about L00 feet southwest of the beginning of the ground scar and near the left edge of the tree swath. No fire damage was evident. About 5 feet of leading edge skin and spar were missing. Several pieces of leading edge skin were located along the wreckage path to the right of the tree swath, as were trailing edge flap pieces. A portion of the right inboard flap was found northeast of the uprooted tree. The No. 2 engine had separated from the nacelle and was located in two sections to the right of and adjacent to the base of the uprooted tree, a but 6 feet forward of the right propeller.





The wing center section and the left and right inboard wing sections were located about 25 feet northeast of the uprooted oak tree: 4 had been badly damaged by fire- The inboard sections were attached by the spar strap, with bolts in place. This area also convenies the main landing gear wheel wells. Examination of the landing gear actuators, the positions of several trailing edge flap tracks, and two separated flap actuators indicate6 that the main landing gear end flaps were retracted at the time of impact.

ruel system components associated with the wing sections outboard of the engine nacelles were scattered along the wreckage path, on the ground, and in the **trees**. Their locations coincided with the fragmentation of the left wing outboard section and the separation of the right wing outboard section. Pieces of fuel cell material, outboard fuel tank filler caps, and fuel lines were identified. There was no evidence of fire damage noted on any pieces of the airplane located southwest of the ground scar.

1.13 Medical and Pathological Information

Autopsies, which were performed on all 14 occupants **by** the Medical Examiner of the Commonwealth of Virginia, indicated *thet* there were substantial impact injuries. Death resulted from the impact-type injuries or from the corbined effects of impact injuries and fire.

Toxicological testing was done by the Bureau of Forensic Science, Commonwealth of Virginia. In ell cases except one, in which ?he blood sample was unsuitable for carbon monoxide determination, carbon monoxide saturation of the blood was less than 7 percent. All drug screens of the captain's samples were negative. In the case of the first officer, blood, urine, and liver samples were positive for diethylpropion at the following levels: blood, 0.04 mg/L; wine, present: and liver, 0.04 mg/kg.

Toxicological analyses of the blood and urine of the flightcrew also were performed by the FAA Forensic Toxicology Research Unit in Okiahoma City, Oklahoma; the results were negative for acidic and neutral **drugs**, basic drugs, and ethyl alcohol. Blood samples taken from the flightcrew were sent to the Center for Rumen Toxicology in Salt Lake City, Utah, specifically to test for cennebinoids and to confirm the finding of diethylpropion. No cannabinoids were detected in ?he blood of either crewmember. Diethylpropion was present at 0.01 mg/L in a blood sample from the first officer submitted on Decembe 17, 1985; however, the drug may have hydrolized (changed its chemical structure), which would explain the lower level of diethylpropion found by the Center for Human Toxicology.

An FAA physician with expertise in drug effects on pilot performance stated that this level of diethylpropion probably had no more effect upon her flying (alertness) than 5 to 6 cups of coffee.

1.14 Pi

There was no evidence of in-flight fire. X severe posternsh fire erupted and extinguished itself.

1.15 Survival Aspects

This accident was nonsurvivable due to excessive decelerative forces, disruption of the occupiable space in the air lane, and the potentsh fire during the breakup end ground impact sequences.

1.16 Tests and Research

1.16.1 Navigation Receivers

At the time of the accident, Henson operated eight Beech 99 &?planes. Each was equipped with two fully functional VHF navigation radios, consisting of a receiver located in the nose of the airplane, a control head with frequency selector located in the center of the instrument panel, and a navigational display located on the captain's instrument panel. 9/ Five airplanes were equipped with a third, completely independent, VHF navigation radio with a navigational display, receiver, control head, and frequency selector located on the first officer's instrument panel. Three airplanes were equipped with slaved, or partially slaved, third VHF navigational displays located on the first The VHF radios were not Identical and the navigational officer's instrument panel. displays were not unitormly positioned within the Beech 99s. Three airplanes, including the accident airplane, were equipped with two fully functional King radios with the navigational displays on the left side of the captain's panel, and one completely independent Narco navigation radio on the lower right side of the first office;'.; instrument panel. (See figure 4.) Two other airplanes were similarly equipped, with the exception that the independent Narco nevigation radio was on the lower left side of the first officer's panel. Two airplanes were equipped with two fully functional Narco navigation radios with navigational displays on the left side of the captain's instrument panel, and one slaved navigational display, which was a repeater of the No. 1 Nerco navigation racio, positioned on the lower left side of the first office-'s instrument panel. One airplane was equipped with two King radios with the navigational displays on the left side of the captain's panel and one partially independent Narco navigation radio with its navigational display on the lower left side of the first officer's panel. The partially independent Narco navigation radio had an independent VCR and localizer with a slaved (repeater off the No. 1 King radio) glideslope.

The independent Narco navigation radios with navigational displays installed on the first officer's panel in six airplanes were incapable of any aura! station identification, in violation of Federal Aviation Regulations (FARs), because the audioidem feature had never been connected. Additionally, the Safety Board was unable Po locate a record of the installation of these independent navigation units on FAA Form 337, Major Repairs and Alterations, or of their inclusion in the airplanes' weigh: and balance data, **also** in violation of FARs.


Both the FAA's Principal Avionics Inspector (PAI) and the Principal Operations Inspector (POI) said that they were aware that the third radio was installed in the B99s, but they stated that they were not aware of the discrepancies noted above. Foilowing the accident, the FAA required Henson to placard 3s "inoperative" the navigation radios on the right panels of *the* remaining five airplanes with independent Narco units until they had been rendered fully functional and were properly documented.

In an effort to determine their operating condition before the accident, the two Gables VHF navigation control heads (type VC-169C), two King navigation receivers (model KNR600A), and one Nsrco navigation receiver (model NAV 122) from the accident airplane were *taken* to Henson Aviation's Avionics Shop in Hagerstown for examination on





⁹/ Navigational displays consist sf omnibearing selector (OBS), course deviation indicator (CDI), glideslope (GS), TO/FROM indicators, On/Off flags, and e scale to indicate the degrees of deflection from the centerline of the selected VOR radial or the localizer and the glideslope. (See figure 5.)






Figure 5.—Enlarged front view NAV 122 and NAV 122A. (Courtesy of NARCO Avionics, Inc.) September 26, 1985. The No. 1 navigation radio frequency selector was found tuned to 110.5 MHz and the No. 2 navigation radio frequency selector was found tuned to either 109.5 MHz or 110.5 MHz. The No. 3 navigation receiver, a self-contained NAV/LOC/GS receiver-indicator, could have been tuned to any of four possible frequencies: 110.5 MHz, 110.05 MHz, 115.5 MHz, or 115.05 MHz. Damage was too severe for any more precise determination of frequencies. The Nos. 1 and 2 omnibearing selectors (OBS) had been installed on the captain's (left) instrument panel, and the No. 3 OBS had been installed on the first officer's (right) instrument panel.

The No. 1 navigation receiver was powered and was determined to be capable of operating and tuning. The correlation tuning between the navigation receiver and the glideslope receiver was found to be accurate. The No. 2 navigation receiver had been compressed longitudinally to about half its normal length, and no attempt was made to power it upon the advice of the manufacturer's representative.

Due to severe fire damage, the No.3 navigation receiver could not be subjected to any testing beyond the frequency determinations, which were accomplished by a comparative examination of a serviceable unit. The OBS potentiometer was removed from this unit a.d submitted for laboratory analysis of the internal wiper arm. Witness marks from the wiper arm corresponded with a selection of 105° in the OBS. The courses found selected in the Nos. 1 and 2 OBSs at the accident site were 015° and 045°, respectively.

Safety Board investigators determined that N339HA probably was equipped with a single Oree-port antenna coupler, equally coupling the three navigational receivers. When the operator tested a similarly equipped airplane, loss of signal strength resulting from the use of a three-port coupler was minimal.

1.16.2 Airplane Clock

The airplane's clock was returned to the Safety Board's Materials Laboratory. The clock had stopped at 1025 and the integral stopwatch indicated en elapsed time of 8 minutes 16 seconds. There were no indications of direct contact with any other objects. Damage to the internal mechanisms was limited to heavy oxidation. None of the gears would rotate. A large resolidified molten metal mess was found blocking the internal works, apparently from a structure originally encircling the clock which was determined to be made from an alloy which has e melting range of 715° F to 740° F.

1.16.3 Powerplants

The engines and propellers were transported to the Service Center of Pratt and Whitney Canada Inc., in St. Hubert, Province of Quebec, Canada, where disassemblies of the engines began on November 7, 1985. The propellers were removed and sent to Pratt and Whitney Canada Inc. propeller overhaul facility in Longueuil, Canada, where the disassemblies began on November 7, 1985.

Both the left and the right engine power turbine disks were shifted from their installed positions. The disk rim *faces* were rubbed rotationally from contacting the power turbine interstage baffies.

Seventeen power turbine blades in the left engine were broken off at various lengths; the remaining blades were complete and bent apposite to the direction of rotation. All of the right engine3 power turbine blades were pushed over the blade



retaining rivet flares toward the downstream side. The left power turbine blade retention tangs (firtrees) were rotationally rubbed, and all the broken blades were pushed forward over the blade retaining rivet flares. Numerous right power turbine blades were forced out of their disk firtree fittings, and the remaining blades were broken off at various lengths. The left compressor turbine blades were complete; however, both the upstream and the downstream faces of the blade firtrees were rotationally rubbed. All of the right compressor turbine blades were complete and appeared to be in normal condition. There was no observable damage on the compressors of either engine. The centrifugal impeller vane profiles had rubbed the impeller housings of both engines.

Disassembly of the right engine fuel control unit and fuel pump showed that all internal components were in normal condition, except for the effects of the ground fire. The left engine's complete accessory gearbox housing and all attached accessories were destroyed, with the exception of some drive gears and the starter generator.

Indentation marks were found on the interior surfaces of both propeller pistons. The mark that was found on the piston of the left propeller was equivalent to a blade angle of about 20° and the mark found on the piston of the right propeller was equivalent to a blade angle of about 22°. The time in the impact sequence when these marks were made could not be determined.

1.17 Other Information

1.17.1 Henson Hiring and Training Data

Henson required a minimum total flight time of 2,500 hours for new hires until about the spring of 1985 when that total was lowered to 2,030 hours. The airline required 500 total hours of multiengine flight time and 75 to 100 hours of actual instrument flight time. According to Henson management, changing conditions in the industry dictated thet the requirements be flexible. In 1985, Henson hired 98 pilots; of these, 17 had fewer than 2,000 hours of total flight time and 4 had fewer than 1,600 hours of total flight time: 14 had fewer than 7: — urs of actual instrument flight time; and 1 was hired in the last 2 years with as few as 154 hours of multiengine time, that pilot being the Erst officer on flight 1517.

Henson had experienced a rapidly increasing turnover rate among flightcrew members in recent years with voluntary Pepertures increasing from 4 out of SO pilots in 1981, to 12 out of 101 *pilots* in 1983, and to 54 out of 195 pilots in 1985. The percentage of voluntary departures from Henson's total pilot population increased from 5 percent in 1981, to 12 percent in 1983, and to 28 percent in 1985. According to the **POI** for Henson, regarding the commuter industry, "Now we are beginning to get to the bottom of the barrel so to speak, and that's part of the problem." He also stated that the qualifications of the new pilots hired by Henson since 1983 were not as high as those whom they replaced.

At the time of the accident, Henson's policy was to request the records of *new pilot hires from the* FAA in Oklahoma City, Oklahoma, through the General Aviation District Office (GADO) in Baltimore, Maryland. Because this procedure took up to 90 days, the pilots were usually flying on the line before their accident/incident and violation records were obtained. In the case of the first officer of flight 1517, neither Henson nor the Baltimore GADO was able to find a request for records from Oklahoma City. Officials of the airline stated that they attempted to contact all former employers





to confirm flight time and to obtain recommendations, but that they had not always been successful ir this endeavor. The airline management also stated that they checked logbooks to confirm flight time.

A check of FAA records revealed that the captain had no record of any accidents or incidents.

The answer to a question on Henson's application form which addressed accidents, incidents, and violations was omitted by the first officer. FAA records revealed that the first officer had three accident/incidents on file: (1) a no-injury incident on November 11, 1982, in which a float struck a fish net with stakes attached while on a takeoff run in glassy water; (2) an accident in which there was one serious injury and three minor injuries on February 22, 1984, resulting from an aborted takeoff, in which the Safety Board determined that the probable causes were a leak in a float assembly, water in the float assembly, and inadequate preflight by the PIC (the first officer on flight 1517); and (3) a no-injury incident on July 12, 1984, in which a seaplane was improperly anchored in a tern nesting area which had been mistaken for a nearby park. Her previous employment was terminated as a result of the February 22, 1984, accident. An official of that organization stated that, in his opinion, the accident was the result of compounded errors in the pilot's judgment.

Henson's 14 CFR 135 initial ground training course consisted of 24 hours of indoctrination and 24 hours of training on the airplane to which the pilot would be assigned. Both the captain and the first officer received their training in this program. Training aids for the Beech 99 consisted of slides and overhead transparencies.

Between 1977 and December 1985, the FAA permitted Henson to flight train its pilots to "proficiency" based on its record of a greater than 80 percent pass rate on check rides with the FAA. This training to proficiency generally took between 5.5 and 6 hours for a new Beech 99 captain. Following the accident, the authority for the reduced training program was rescinded by the FAA and, subsequently, Beech 99 captains were required to complet - 10 hours of flight training and Beech 99 first officers were required to complete 5 hours of flight training. According to the testimony of Henson's POI, the rescission of Henson's authority to train to proficiency was the result of the 40 ercent rate at which the Henson captain and first officer candidates were failing their check rides in the deHavilland DHC-8. The POI attributed this high failure rate to a decrease in the quality of training i ecause of the rapid turnover of management, flight instructors, check airmen, and line captains. He also stated that it was increasingly difficult for Henson to retain qualified instructors and that they were required to perform line flying duties in addition to instructional duties.

Instrument training in the Beech 99 was conducted without the use of a view limiting device (hood). To accommodate the absence of a hood, the seat of the pilot receiving the training was lowered to restrict vision. According to Henson instructor pilots, this method was used in the interest of safety, since a large cumbersome houd also might obstruct the vision of the check pilot. The FAA POI said that he was aware of this practice and that it was an acceptable practice. The POI, who had flown 3,000 hours as PIC in a Beech 99, also stated that flying from the right seat by reference to instruments on the left panel should not be a problem to a first officer in a line flying situation.

The IOE was conducted in accordance with the requirements of 14 CFR 135, which consisted of 20 hours of flight time in the Beech 99. According to Federal regulations, the 20 hours could have been reduced to not fewer than 10 hours by additional landings per hour of flight time.



Henson had a left seat familiarization program for first officers who were about to be upgraded to captain; under the program, the first officer flew in the left seat, but not as PIC, and with restricted gross weight requirements and higher landing weather minimums. The captain of flight 1517 had completed this program before being upgraded to captain.

Henson captains were provided with one set of approach end *en* route charts to share with the first office? in the cockpit. According to Henson policy and practice, the flying pilot had custody of the approach chart.

1.17.2 Noise Level in the Beech 99

Henson supplied its pilots with Telex headsets. Some of the pilots said that, for protection from the high noise level in the Beech 39 cockpit, they had purchased earpieces, which were individually fitted to the external ear, while others had purchased noise attenuating headsets. None of Henson's Beech 99s were equipped with a mew interphone system. Other Henson pilots said thet both the captain and the first officer on flight 1517 had purchased their own noise attenuating headsets. Although one headset was found et the accident site, because of fire damage, the Safety Board was unable to establish that the pilots were wearing their headsets during the flight.

Noise levels in the Beech 99 were thoroughly reviewed in the Safety Board's investigation and analysis of the Cascade Airways' accident in 1981, 10/ Two cockpit noise-related recommendations to the FAA emanated from the Cascade accident: one requested the FAA to establish maximum cockpit noise levels which will permit adequate flighterew communication, and one requested rulemaking to require the installation of crew interphone systems in aircraft which exceed the establisher! noise level maximum limits. The airplane in the Cascade Airways accident was e Beech Model A99; however, according to Beech Aircraft Corporation, there are no significant differences in cockpit nose levels between the A and B models. In the Cascade Airways investigation, cockpit noise levels in an A99 were measured at a point just to the right of the captain's heed at a 95 percent RPM power setting with 1,100-foot-pounds of torque. (This is equivalent to normal cruise power.) The sound pressure levels under these conditions measured 97 dB(A)or 87.7 PSIL. 11/ In July 1982, an FAA contract report 12/ agreed with the Cascade report that the noise levels in the Beech 99 were excessive. The report went on to state that it recommended "adoption of a noise level fence (limit) of PSIL=78," that reducing noise at the source was impractical, and that "interphone systems can lead to better signal to noise ratios (than currently present) if users are taught to use good microphone technique."

Interior sound level measurements provided by Beech showed that the noise level was a? its greatest during (akeoff, at 88.3 PSIL. Additional measurements resulted in 84.8 PSIL at cruise and 77.9 PSIS at approach power. According to the testimony of audiologist Dr. Jorry Tobias, an intelligibility problem is created by noise, which requires shouting in the cockpit, and shouted speech becomes even less intelligible. The crew of

^{10/} Aircrant Accident Report-"Cascade Airways, Inc., Beech 99, N390CA, Spokane, Washington, January 20, 1981" (NTSB/AAR-81/1).

^{11/} PSIL: Preferred-frequency speech interference level, which is the mean of the sound pressure levels of 3 octave bands (500, 1,000 end 2,000 Hz), is considered meaningful to speech communication. The dB(A) measurement includes all octave bands.

^{12/ &}quot;Cockpit Communications Interference," FAA Order No. DTFA-Ø1-82-P-81561.

flight 1517 would have further reduced their ability to hear each other if they were using their sound attenuating headsets (for hearing protection). Also, according to Dr. Tobias, author of the FAA Contract Report, human beings automatically adjust their vocal levels to accommodate the environment; consequently, with the headsets on to cut out much of the noise, speech would tend to soften, making communications even more difficult. According to Henson pilots, some hand signals were used during takeoff, but these did not appear in the Henson Operations Manual.

An additional noise related problem, confirmed by several Henson pilots and the POI, was the absence of a door between crew and passengers in ?he Beech 99. Generally, conversations between a captain and a first officer had to be shouted during high noise periods, especially if heaping protection was worn. As a result, several rows of passengers could hear any verb83 exchanges. According to D. Tobias, an environment with a 77.9 PSIL would require most women to shout to be understood. On two of the first officer's flights in Beech 99 airplanes, the crew had entered in the Eight logs of the respective sirplanes comments about the need for an intercom system in the cockpit. On September 3, 1985, in N396HA, it was noted, "AC loud-needs intercom system for communication," and on September 14, 1983, in N496HA, it was noted, "Aircraft needs an intercom system-it is very difficult to talk and hear between both pilots."

The first officer had also complained both to her roommate and to her husband about the difficulty of communicating in the Beech 99 and of her desire for en interphone system. None of Henson's Beech 99s were equipped with a crew interphone.

1.17.3 Henson's Approach Procedures

According to Henson's Chief Pilot, procedures in the Beech 99 on an ILS approach include the following: cross the marker (LOM) outbound st 160 knots, proceed outbound on the procedure turn a i4C knots, extend 30 percent flaps at 140 knots, intercept the localizer at 120 knots, gear down at glideslope Intercept, and extend 100 percent flaps before landing. (Analysis of the radar data indicates that the groundspeed of flight 1517 was 180 knots or the inbound leg of the procedure turn.)

According to a former Henson flight instructor and check airman, Henson's policy requires that, before beginning the approach, the flying pilot relinquishes control of the airplane to the nonflying pilot in order to study the approach chart and to set the correct frequencies into all navigational radios. In this sirplane, the first officer could easily reach the frequency selectors far all navigation radios. After the flying pilot resumes control, the nonflying pilot then briefs the flying pilot about field elevation; inbound course; initial approach altitude; decision height; approach speed, time an8 rate of descent; and missed approach procedures. In a review of the factual informstion contained in this report, Henson's chief pilot concurred with this summary.

According to the Henson Operations Manual, before landing the pilots should review the approach speed, Vref, and the missed approach power setting. The nonflying **pilot** should call out the following: leaving one step down altitude for mother, any deviations from the approach course, any significant airspeed deviations in relation to Vref, checklist items not completed, and 100 feet above each step down altitude. At the final approach fix, the nonflying pilot should cross check both altimeters and call out any discrepancy. At all times during the approach, the nonflying pilot should monitor the flight and navigation instruments and call out any irregularities or the appearance of warning flags. Finally, if at any time during the approach the runway or related lighting is sighted, the nonflying pilot is required to advise the flying pilot.



Henson Airlines' allowable deviation from the localizer and glideslope on an ILS approach in training situations was one dot. However, in line situations, the company allowed up to a full scale deviation. 13/ (See figure 5.)

Flight 1517 flew southwestbound on Victor airway 143 (V-143) en route to CEROL intersection. The flightcrew would have been navigating off the Montebello VOR 036° radial with 216° selected in the OBS. Upon reaching CEROL intersection, the flightcrew would have navigated directly to STAUT, a nondirectional beacon (NDB) located et the outer marker (LOM) and designated as the initial approach fix (IAF). After *leaving* CEROL, there would be no further need to have MOL in any of the VHF navigation receivers, and company policy dictated that the ILS frequency be placed into all three receivers for the approach.

1.17.4 Flight Check of 110.5 MHz at SED

Since 110.5 MHz was a possible choice of frequennies found in all three navigation radio control heads, Henson personnei performed a flight demonstration et SHD on September 27, 1985, at an altitude of between 2,700 and 3,700 feet with all three radios tuned to 110.5 MHz. According to the pilots, the No. I navigation receiver sensed nothing et any time during the flight. The No. 2 navigation radio was alive within a 4-mile radius of the airport and the localizer flag disappeared, the CDI gave positive indications, there was a "TO" indication, and the correct Morse code identification for I-SHD (109.5 MHz) was received. The No. 3 navigational display in the test airplane, which had e slaved glideslope off the No. 1 radio and an independent localizer with no audio-iden?, showed a localizer flag at all times. No bench check was conducted on any of the radios following the flight.

On October 1, 1935, the FAA made a specie! flight inspection to determine if any usable signal on frequency 110.5 MHz existed in t3e area. The frequency wes checked from 50 miles east of SHD, from 7.500 feet to the airport st ground elevation. At no time was any signal or Morse Code identification received on 110.5 MHz. Paired TACAN/DME channel 42 also was checked and no signal was received.

1.17.5 Flight Demonstration of Montabello VOR 045° Redial

On September 25, 1985, the Safety Board conducted a flight demonstration aboard a Beech Baron supplied and flown by a Beech Aircraft Corporation pilot. Representatives of all parties except the FAA were present. The No. 1 navigation radio was tuned to frequency 112.6 MHz (MOL? and the No. 2 navigarion radio was tuned to 109.5 MHz, the SHD localizer. The pilot attempted to fly the approach as published, but navigating by the MOL VOR 045° radial instead of the localizer. Ke stated that he thought that he was doing a good job of flying the false "localizer." The course took the airplane directly to the accident site. The glideslopr in the No. 2 navigation radio appeared to be usable until about 2 miles before the accident site. After crossing the true localizer course, the ADF indicated that the airplane was east of the desired course. The ADF display consists of a compass rose with a needle which points to the low or middle frequency NDB to which its frequency selector is tuned. Direction is indicated to the pilot as a magnetic bearing or as a relative bearing to the longitudinal axis of the aircraft

13/ The dot; on the face of a VHF navigation instrument represent the degree of deflection from the selected course. A full scale deflection on the localizer indicates that an aircraft is 2.5° or more off course. Full up Ro full down deflection on the glidescope represents a total of 1.4° , or 0.7° above or below the glideslope.



depending on what type of instrument is installed. N339HA was equipped with an indicator which presented the relative bearing to the station. The pilot of the demonstration flight said that he thought it took a long time to intercept the faise "localizer." The distance between the true localizer course an! the MOL 945° radial is about 82 nautical miles, or about 4 minutes at 120 knots,

1.17.6 FAA Surveillance

Henson holds Air Carrier Operating Certificate No. 21-EA-1, dated May 29, 2969, issued by EA-GADO-21, Baltimore, Maryland. The certificate, with two separate sets of approved operations specifications, authorizes Henson to operate under both 14 CFR 121 and 135. Only the records pertaining to 14 CFR 135 were examined since the accident airplane was operating under that regulation. In 1985, the following inspections were conducted: three en route, *six* ramp, one cabin, and two training inspections. The overall performance of the airiine was found to be satisfactory.

During the first Nstional Air Transportation Inspection (NATI I), conducted by the FAA between March 4 and March 25, 1984, Henson received a satisfactory overall rating and was not required to undergo NATI II, e followup inspection of carriers found deficient during NATI I. The NATI inspections were special programs of increased surveillance of air carriers operating under 14 CFR 121 and 135.

One **POI** was assigned to Henson Airlines by the FAA's Baltimore GADO. He stated that he normally devoted about 60 percent of his time to Henson, half of which was spent in surveillance activities. However, since April 1985, almost 100 percent of his time with Henson had been involved in the issuance of operations specifications and approval of the operations manual, approval of the training program and cabin safety procedures, and pilot certification duties related to the addition of the deHavilland DHC-8 to Henson's fleet. The POI estimated that he had not flown on a Beech 99 training or proficiency ride for a but 3 months before the accident and that all Heech 39 training and proficiency flights were conducted by FAA designated company check airmen. He said that he last attended a ground training class in June 1985. He conducted 100 percent of tire check rides in both airplanes, the DHC-7 and -8, operated by Henson under 14 CFR 121.

1.17.7 Relationships Between Pilot Error and Stressful Life Events

Research conducted at the Naval Safety Center in Norfolk, Virginia, has evaluated the relationship between pilot error and stressful life events \sim behaviors indicative of stress in naval eviators. 14/ The study, which analyzed 737 questionnaires concerning stressful Life events which were completed by naval aviators who were involved in major aircraft mishaps over a 4-year period, determined that those pilots who were causally invoked could be distinguished from those who were not on 10 of the 22 stress and personality questionnaire items. 15/

Three of those distinguishing items were: recent engagement to be married (significant at 0.05): recent career decision (significant at 0.01); and financial difficulties (significant at 0.05). The authors concluded that these three *factors*, unlike the



^{14/} Alkov, R.A., Gaynor, J.A., and Borowski, M.S., "Pilot Error as a Symptom of Inadequate Stress Coping," <u>Aviation, Space, and Environmental Medicine</u>, V56 (3), 1985, p. 244.

^{15/} The Fisher-Irwin Exact Test (One-Tailed) was used in the study to determine these factors which distinguished ti-e two groups and their significant levels.

remaining seven, "might be thought of as stressors that discriminated the group of amators who contributed to the outcome of their mishaps," rather than behaviors resulting from stress. Symptoms of an aviator's inability to cope with these stressors mag manifest themselves as "acting out" behavior or as human error mishaps.

In a 1982 paper which discussed life change measurement in Canadian forces pilots, the suthors concluded:

... the effect af excessive life changes as a contributing factor to personal stress and illness merits further attention if a screening tool is to be developed to assess and predict accident-prone aviators. 16/

1.17.8 Emergency Guidelines

Flight 1517 never declared an emergency and never reported a missed approach or a climb to a minimum safe altitude. The following emergency guidelines address Federal regulations and advisory information for a pilot who is uncertain of the position of the aircraft being flown.

Title 14 CFR 31.3:

(a) "he pilot in command d an aircraft is directly responsible for, and is the final authority as to, the operation of that aircraft.

(b) In an emergency requiring immediate action, the pilot in command may deviate from any rule of this Subpart or $\boldsymbol{\sigma} \boldsymbol{f}$ Subpart B to the extent required to meet that emergency.

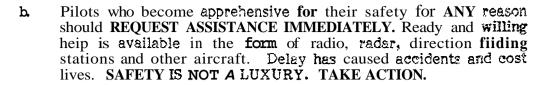
* * *

The Pilot/Controller Glossary in the Airmen's Information Manual defines an emergency as "a distress or urgency condition," and further defines an urgency condition as "a condition of being concerned about safety, and of requiring timely but not immediate assistance; a potential distress condition," and a distress condition as "a condition of being threatened by serious and/or imminent danger, and of requiring immediate assistance."

The Airman's Information Manual, Chapter 5 Emergency Procedures, C5-S1-1, contains the following discussion:

a. An emergency ean **be** either a distress or urgency condition as defined in the Pilot/Controller Glossary. Pilots do not hesitate to declare an emergency when they **are** faced with distress conditions such as fire, mechanical failure, or structural damage. Rowever, some are reluctant to report an urgency condition when they encounter situations which nay not be immediately perilous, but are potentially catastrophic. An aircraft is in at least an urgency condition the moment the pilot becomes doubtful about position, fuel endurance, weather, or any other condition that could adversely effect flight safety. This is the time to ask for help, not after the tituation has developed into a distress condition.

16/ Haakonson, P.M., and McCarron, N.H., "Recent Life Change Measurement in Canadian Forces Pilots," Aviation Space and Environmental Medicine, V53 (1) 1982, p. 6.



2 ANALYSIS

2.1 General

Henson flight 1517 failed to arrive at its destination, Shenandoah Valley Airport, following a routine flight. The Safety Board's investigation showed that the flightcrew was currently certificated to conduct the flight. The Safety Board concludes that the first officer was flying, since the captain made all of the radio communications throughout the flight from Baltimore-Washington International Airport, and since it was compsny policy for the nonflying pilot to operate the radios.

The first indication that there may have been a problem occurred after radar service had been terminated when the captain responded, at 1014:19, to a position request from the air traffic controller that, "... we were gonne ask you we're showin a little west of course the inbound course here." This response suggests *e* lack of certainty on the part of the captain as to the position of the airpiane. At that time, the airplane had been east of the localizer course for more than 3 minutes, on a projected track of about 975°. At 10:15:55, after radar contact was lost, the captain asked if the controller showed the airplane east of course, indicating further confusion on the part of the flighterew. At 10:17:49, the controller suggested that the crew of flight 1517 execute a missed approach if they were not established on the localizer. The crew did not reply. A? no time did the crew of flight 1517 suggest that they might have been experiencing a navigation radio or instrument malfunction.

A communications search was unsuccessful and search and rescue activities resulted in the location of the airplane about 8 hours later at an elevation of 2,400 feet and about 6 miles east of the airport. A smouldering fire was burning itself out and there were no survivors. It was determined that the airplane had impacted on a magnetic course of 045° in controlled flight with landing lights on end with gear and flaps retracted. (The 045° course of the airplane was on the 045° radial of the MOL VOR and the localizer course for the ILS runway 4 approach to SHD was also 045°.) The trees were broken in a relatively level straight line, indicating that the airplane was in a wings level, fuselage level flight at initial impact. There were propeller slash marks on both sides of the centerline, indicating that both engines were running and under power.

22 Airplane and Powerplants

No evidence was discovered to indicate that the structural integrity of the airplane had been compromised before contact with the trees. All observed damage was the result of passage through the trees, ground impact, and the postcrash fire. All structural separations were the result of overload. Consequently, the Safety Board concludes that there was no in-flight failure or malfunction of the airplane structure in this accident and that there was no in-flight fire.

The **physical** damage **to**, and the condition of, the airplane's engines **and** propellers indicate that both engines were operating at impact. Disassembly of the engines revealed the presence of rotstional damage t5 the power ana compressor turbines



of both engines. Disassembly of the propellers revealed blade angles of about 20° for the left propeller and blade angles of about 22° for the right propeller, indicating that the propellers were in low pitch, as might be expected for an approach or missed approach. However, the time in the impact sequence when these blade angles were imprinted on the propeller pistons could not be determined. The condition of the engines indicated that the fuel systems of both engines were functioning and were supplying the engines with fuel until impact. The review of maintenance records for N339HA disclosed no repetitive or chronic discrepancies, or component failure trends which could have contributed to the cause of this accident. All ADs had been complied with and all time/cycle life limited components had been replaced. The Safety Board concludes that both engines, the propellers, and their various accessories were operating normally until the initial tree contact and that in-flight failure or malfunction of the airplane's powerplants did not contribute to this accident.

-26-

2.3 Systems and VHF Navigational Radios

No evidence was found to indicate any preimpact failure or malfunction of the airplane's electrical system, flight control system, flight instruments, or navigational instruments or radios. Two recent discrepancies related to fight or navigation instruments/radios had been corrected. The Safety Board notes that the discrepancy in N339HA's flight log regarding the first officer's navigation radio was in the opposite direction of an error which might have led the accident airplane to the east of course.

The ADF was destroyed by impact and fire. No witness marks were left by the needle and the fact that the flightcrew successfully navigated to STAUT is strong evidence that there was no malfunction of that instrument. However, a malfunction of the ADF radio or antennas cannot be completely ruled out.

The three YHF radios shared a common antenna, and N339HA probably was equipped with a three-port antenna coupler. When a similar antenna coupler on another Beech 99 was tested by the operator, the loss of signal strength was minimal, so that signal attenuation resulting from the use of a common antenna is not considered to be a factor in causing a navigational equipment malfunction.

The Safety Board considered the possibility of an antenna malfunction which would affect all three VHF navigations! radio receivers In an identical manner. There were no navigational problems before the airplane reached STAUT, so any malfunction would have had to occur after that point. The ADF antenna was separate, so the ADF needle should have been clearly indicating that the airplane was east of course, since it always points directly to the station. Finally, the airplane was outside the full scale deflection limits of the localizer for more than 4 minutes before tie captain's last transmission. Also, the airplane must have been receiving a signal, either VHF or LF, since the captain's transmissions indicate that he thought they were east of course a 10:15:55. The safety Board believes that a malfunctioning anterna was not a factor In this accident; however, such a malfunction cannot be completely ruled out.

One system irregularity found in the accidect airplane was the installation of one of the three independent navigation receivers without audio capability for use in positive aural identification of navigational facilities. A Major Repair and Alteration form (FAA form 337) had not been prepared listing its installation, and it did not appear in the airplane weight and balance calculations. This radio's navigational display was



installed on the lower right side of the first officer's instrument panel. The Safety Board does not believe that the paperwork irregularity relative to the installation of the No. 3 navigetion radio contributed to the accident.

In postaccident testing, only the No 1 navigation receiver could be operated and tuned- Both the Nos. 2 and 3 navigation receivers were too severely damaged for any testing beyond frequency determination. However, since the flightcrew navigated successfully to CEROL and since they did not suggest to the ATC controller that they were having my radio difficulties, the Safety Board believes that the VHF navigation radios probably were functioning properly; however, e malfunction of one or more of the VHF radios cannot be completely raled out.

An examination of the three navigation radio control heads at Henson Aviation's Avionics Shop indicated that, at the time of the examination, the No. I control head was tuned to 110.50 MHz; the No. 2 control head was tuned to either 109.50 MHz, the localizer frequency (I-SHD), or 110.50 MHz; and the No. 3 control heed (the first officer's) could have been tuned to any one of four possibilities: 110.85 MHz, 110.50 MHz, i15.05 MHz, or 115.50 MHz. None of these were the correct setting for I-SHD (109.5 MHz) or MOL (112.6 MHz). It was not possible to determine conclusively which, if any, of the frequency readings found at the time of the examination were the frequencies which had been selected by the flightcrew before the approach. Impact forces were sufficiently great to move the tuning shafts. It is possible that the pilots mis-set, or failed to reset, all three radios. Also, it is possible that frequencies were changed, or were in time process of being changed, just before impact, perhaps after a mistake was discovered. The fact that the choices of frequencies found in all three control heads were inconsistent with the expected settings, with the exception of the possible choice sf 1C3.5 MHz in the No. 2 control head (I-SHD), leads the Safety Board to conclude that the possibile frequency settings which were found in the control heads were not necessarily those selected by the pilots during the approach, but that they resulted from impact forces. The Safety Board concludes thet all systems probably were operating normally at the time of the accident and the navigation frequencies selected before impact cannot be determined.

24 Airplane Clock and Captain's Watch

The airplane clock did not appear to have sustained a sufficiently severe direct impact to stop the works. It probably stopped sometime after the impact due to fire. Consequently, the accident probably occurred earlier than 1026 as indicated on the clock face. If the integral stopwatch had stopped at impact, the 3 minutes 16 seconds indicated could possibly represent the elapsed time after the airplane crossed STAUT; the pilot may have begun timing on the stopwatch at the outer marker to monitor the procedure turn and final approach. The time of 1022 found on the captain's watch probably indicates that it continued to run after impact, since flight x517 did not respond to the controller's cell st 1017:49 suggesting a missed approach.

25 Meteorology

At the time of the accident, instrument meteorological conditions (IMC) existed in the area from the cloud bases at abut 2,900 feet to the cloud tops at about 5,000 feet. There was no significant windshear and no turbulence, other than light chop, in the area. The freezing level was above 10,000 feet, so airframe icing was not a factor in the accident. "hat portion of the NWS Area Forecast pertinent to the time and place of the accident was substantially correct.







Surface weather observations were made by Henson employees who hold certificates issued by the NWS. The NWS had conducted required inspections at the SAWRS and had rated it "excellent." Weather also was available to the flighterew while in flight from AWOS over STAUT, the LOM. The AWOS had not received periodic inspections as specified. According to the NWS, it is not required to inspect AWOS facilities and, according to the FAA, it is not responsible. The Safety Board is currently corresponding with the FAA regarding who is responsible for the inspections.

Flight 1517 received the 0845 observation at SHD from the Gordonsville low altitude controller at 0957:43. About 1005, the flightcrew contacted the SHD station agent, who did not transmit the 0945 observation. According to the agent, this would be routine unless the weather was "bad" (low ceilings, low visibilities, or strong crosswinds). However, Tight 1517 received the 0945 observation when the flightcrew contacted UNICOM following their in-range cell to Henson. The 0945 observation reflected that the ceiling was 1,000 feet lower than it had been at the 0845 observation. However, at 1,000 feet a.g.l., it was still well above the published decision height of 300 feet a.g.l., and the visibility remained at ? miles with haze no longer noted. The temperature remained at 63° F, and the wind remained calm. The altimeter setting had changed from 30.19 inHg to 30.20 inHg.

According to pilots who had made the approach into SHD shortly after the accident, weather conditions on the approach were a little worse than the surface observations had suggested. The pilot who landed about 1100 had been holding for about 40 minutes at STAUT. His estimates of ceiling and visibility were 500 feet a.g.l. and 3/4 mile. He stated that he obtained temperature and wind information from AWOS, but did not remember what it was. (AWOS data are not recorded.) The pilot who landed about 1110 estimated ceiling and visibility to be 500 to 700 feet a.g.l. and 1 1/2 to 2 miles.

The fact that the actual weather was worse than reported led the Safety Board to consider what effect, if any, this may have had on the flightcrew's conduct of the approach. If the bases of the clouds were as reported (1,000 feet a.g.l.), the pilots would expect to break out and see the ground at about 2,200 feet m.s.l. However, because the cloud bases may have been about 500 to 700 feet a.g.l., the pilots would not have seen the ground until descending through 1,900 to 1,700 feet. With the expectation of breaking out at or near 1,000 feet a.g.l., the pilots might have been less concerned about precision on the approach than they would have been if the ceiling and visibility were lower and, when they became unsure of their exact location, they might have been less concerned about taking immediate action. Therefore, although imprudent, the pilot's failure to maintain the proper altitudes for the approach and the delay in initiating a missed approach may be explained, in part, by the relatively high ceiling and visibility reports. Whatever confusion which may have existed in the cockpit about the exact location of the airplane in relation to the localizer and glideslope, if the pilots believed they were relatively close to the localizer, they would believe that they had sufficient terrain clearance until breaking out of the clouds around 2,200 fet. The apparent controlled flight into the trees at 2,400 feet suggests that the pilots were in control of the airplane and may have been slowly descending intentionally without great concern. The absence of radio calls to the contrary supports this hypothesis.

Regardless of the fact that the actual weather may have been a little worse than reported, the Safety Eoard concludes that weather was a factor in the accident only to the extent that it necessitated an instrument approach.



2.6. Misinterpry action or Malfunction of Altimeters

The altimeters installed on both sides of the instrument panel were of the design commonly referred to as three-pointers. Three separate pointers rotate to indicate increments of hundreds, thousands, and ten-thousands of feet of altitude. Mis-setting of altimeters by the pilot; is not suspected in this accident because both altimeters were found set very near the correct setting of 30.20.

A mechanical error in one or both altimeters aboard N339HA was not considered a rersonable possibility since the radar data and the ATC transcript showed that flight 1517 was cruising at 6,000 feet and, et 0959, flight 1517 was cleared for the approach and instructed to cross CEROL at 5,000 feet. Radar data showed a descent to 5,000 feet and, following a break in radar coverage, it showed a return at 4,600 feet followed by a steady descent until the last return at 2,700 feet. Therefore, the comparisons of radar data altitude readouts match the altitudes which should have been flown, until the descent below 3,300 fee?, and do not suggest that flight 1517 experienced any mechanical problems with the altimeter.

The Safety Board also considered the possibility that the first officer may have misread her eltimeter by 1,000 feet and that the captain may have, at the same time, failed to monitor closely the approach. If both pilots misread and/or failed to monitor the altimeters, it possibly could explain the airplane's continued descent io 2,700 feet while still in the procedure turn and before intercepting the localizer. The impact at 2,400 feet, nearly 1,000 feet lower than the procedure turn altitude of 3,300 feet, could heve occurred if the crew thought thep had noi yet completed their descent to 3,300 feet xnd if they were still waiting for the localizer needle to center.

A NASA quarterly report states, in an article regarding altimeter reading and setting errors, that most Aviation Safety Reporting System (ASRS) incident reports are either 1,000- or 10,000-foot altitude reading errors and that the accuracy end error response was poorest for the three-pointer altimeter. <u>17</u>/ However, the greatest potential for error in reading the Three-pointer altimeter exists when they ere installed in modern high performant aircraft, which generally operate st much higher altitudes than previous generation aircraft and which are capable of rapid climbs and descents. The Beech B99 is not pressurized and does not operate at altitudes higher than 10,000 feet unless oxygen is available to the pilots.

it is possible, but highly unlikely that one or both pilots left the eltimeter out of his or her instrument scan for sufficient time that 1,000 fee: of altitude was lost without perception by the pilots in a descent from 6,000 to 2,408 feet. If a greater altitude change had occurred, such an error would be easier to understand. However, for this to happen, the first officer, who was probably flying, would have had to ignore the altimeter 1,000-foot needle for some *time*, while the captain would heve had to fail to monitor the altimeters during the same time period. Further, misreading the altimeter would not account for the fact that the eirplane was about 6 miles east of the approach course for SHD. Therefore, the Safety Board does not believe that the misinterpretation or malfunction of altimeters was e causal factor in this accident.

17/ Hemingway, John C., "Altimeter Readings and Setting Errors, NASA Quarterly Report No. 12, Dec. 1980, pp. 19-27.

2.7 Air Traffic Control and Airways Facilities

The investigation revealed that ATC procedures as applied by €he Washington ARTCC Gordonsville low radar (R31) controller were proper and in accordance with FAA Handbook 7110.65.

Two questions arose regarding the exchanges between the R31 controller and flight 1517. The first question concerned the R31 controller's request at 1014:18 for a position report from flight 1517. The request was made for planning purposes since other flights were waiting to make the approach. The second question concerned the R31 controller's suggestion et 1017:49 that flight 1517 execute a missed approach if not established on the localizer. The suggestion was based on his past experience regarding the amount of time it took for a Beech 99 to complete the approach to SHD. The Safety Board noted that both the controler and the station agent apparently sensed that too much time had passed during the approach without the airplane landing or reporting a missed approach.

A flight inspection of the ILS at SHD was conducted by the FAA OR September 23, 1985. All components were operating within specifications and the SHD ILS was certified for use upon completion of the flight inspection. FAA ground and Right inspections of the MOL VOX determined that the facility was operating within prescribed limits. An FAA flight inspection of the Washington ARTCC radar, transponder, and radio communications frequencies was also conducted and ai? were found to be operating within prescribed limits.

The pilot of the Beech 58 Baron which held at STAUT for 40 minutes, noted that the quality of reception of the compass locator/marker was suitable for navigation and that the coupled approach he subsequently made into SHD was very stable. That airplane tracked in from the southwest and entered holding et STAUT. According to the pilot, he was using both the NDB end the the localizer for navigation. At no time did he experience any difficulty with localizer reception or NDB reception. Since this pilot monitored the localizer continuously throughout the time period that flight 1517 was attempting to execute the ILS approach, it is obvious that flight 1517's failure to intercept the localizer was not caused by an interruption of the localizer signal. The Baron's flight was plotted on radar from 1002:54, ai which time flight 1517 was a 6,000 feet northeast of CEROL, and he was tracking the localizer inbound from the southwest.

The fact that frequency 110.5 MHz was Found in the No. 1 navigation receiver st the time of its examination and was among the choices of possible frequencies found in the Nos. 2 and 3 navigation receivers as well, suggested the possibility that one or more of the navigation receivers was tuned to 110.5 MHz instead cf 109.5 MHz, anti that the ground equipment was emitting a usable signal which could be received on that frequency.

'io test the validity of this theory, Henson personnel. flew the approach in another Henson Beech 39 airplane with all three navigation receivers tuned to 110.5 MHz. A signal was received on the No 2 receiver only, but its reception was limited to a 4-mile radius of the airport, all to the northeast af STAUT. However, the accident airplane Aid not appear to have any navigational problems in that area; therefore, it is difficult to draw any conclusions from this test flight which apply to any possible damagation problems of flight 1527. Further, the receivers from the test airplane were not bench checked after the test night, although the airplane continued to fly in revenue service. The FAA subsequently conducted a flight inspection of frequency 110.5 MFz in the vicinity of SHD, the flight did not receive, a any time, a signal or Morse Code identification. The Safety





Board concludes that there apparently was a performance deficiency in the navigation receive? which received a signal on 110.5 MHz on Henson's test flight. It is not possible to determine if the accident airplane was equipped with a navigation receiver which had a similar performance deficiency; however, if there had been, the pilots should heve had sufficient indications of receiver deficiencies or malfunctions during the approach to have notified ATC and to have safely abandoned the approach.

The Safety Board concludes that no elements of the Air Traffic control system or Airway Facilities contributed to the cause of this accident.

2.8 Montebello VOR 045° Radial Theory

Given that there were no known problems with the airplane, its night systems, the weather, or the airborne or ground based navigation equipment, and there was no evidence of flightcrew incapacitation, it is clear that operational and human performance issues played a significant role in this accident. If all of Henson's procedures had been followed, and if the correct navigational frequencies had bees selected, the approach should have been flown successfully by this flightcrew. Therefore, the Safety Board believes that the most plausible reasons for the navigational error that placer? the airplane almost 6 miles east of the ILS localizer course included the flightcrew's failure to follow recommended instrument flight procedures, such as properly tuning and identifying navigation facilities, maintaining prescribed altitudes, making prescribed altitude callouts, observing TO/FROM indications, observing "flags," cross-checking the navigational displays, and comparing VRF navigation indications with the ADF indications.

When Safety Board investigators conducted a flight check of the MOL VOR 045° radial to test the hypothesis that the flighterew might not have changed the navigation frequency on one or more of the VHF navigation radio control heads from the MOL VOR to I-SHD, it was found that the 045° radial of the MOL VOR led almost directly to the accident site. This radial was selected because the inbound course of I-SHD is also 045° and because it is a common practice for pilots to select time inbound ILS course on the OBS as a reminder to them of the correct course. (This action is not necessary for proper sensing of the localizer signal, but merely provides a convenient heading reference.)

According to Henson's chief pilot, before reaching CEROL the Nos. 1 and 3 VHF navigation radios should have been tuned to the Montebello VOR and the No. 2 VHP navigation radio should have been tuned to the Shenandoah ILS. Henson's policy was to set all three VHF navigation control heads to the ILS frequency after leaving CEROL. An ADF is required for the ILS approach to SHD. Therefore, the NDB (STAUT) frequency would have been selected before reaching the CEROL intersection, since the NDB is the only facility which provided direct guidance from CEROL to STAUT. STAUT was the initial approach fix (IAF) as well as the final approach fix (FAF). Since the radar returns indicate that the airplane was flown from near CEBOL directly to STAUT, the correct NDB frequency must Rave been selected and the facility must have been functioning properly, as attested to by the pilot of the Beech 58 Baron.

Henson's procedures require that the flying pilot set all the navigation radios. However, in *the* accident airplane, the third navigation radio's frequency selection was located an the right side of the first officer's instrument panel, beyond the normal reach of anyone sitting in the left seat. The captain of flight 1517, because of his experience in two-pilot flight operations, may have assumed that the *first* officer had complied with company policy and had set I-SHD into the No. 2 navigation radio before reaching CEROL and into the Nos. 1 and 3 VHF navigation radios after leaving CEROL. However, if the pilots forgot, and if none of the VHF navigation radio frequencies were changed from



those which should have been selected when the airplane was inbound to CEROL from the north, then the flightcrew would have received information from the MOL VOR on the Nos. 1 and 3 navigation displays. The No. 2 navigation receiver may have been inoperative or may have been mis-set to 110.5 MHz. However, when an attempt was made to determine frequency selections in the VHF navigation radios, the No. 2 control head was the only one with 109.5 as a possible selection and the No. 2 OBS was observed at the accident site to have 045° selected. However, a failure or mis-seting of the No. 2 navigation radio during the flight could not be completely ruled out.

Some of Henson's Beech 99s had navigational displays on the first officer's instrument panel which were slaved to the captain's No. 1 radio and others which were independent. The third radio in the accident airplane was a completely independent self-contained navigation unit. Consequently, because Henson's pilots frequently flew in several different airplanes on any given day, it would be possible for a pilot to forget which particular cockpit configuration was in the airplane on any given flight. The first officer on flight 1517 was new to the company, had low multiengine time, had low instrument time, and was making her first instrument approach into SHD in IMC. Therefore, the possibility exists that she forgot the cockpit configuration of N339HA and thought she had a slaved unit which would be set automatically at the same time she or the captain may have set the No. 1 receiver, rather than an independent unit which had to be set separately. Or, she may have been so preoccupied with flying the airplane in instrument flight conditions that she simply forgot to set any of the radios but remembered to place the final approach course heading of 045° into her OBS.

If the first officer was using the MOL VOR to navigate, this could also explain the imprecise execution of the procedure turn. If the first officer had thought she was flying outbound from STAUT on the localizer backcourse, but her VHF navigation radio was actually tuned to the MOL VOR, with the 045° radial in the OBS, the CDI would have been on the right side of her navigation display, indicating that she should fly to the left to correct her course, which the radar plot shows that she did. 18/

The outbound track of the procedure turn was about 254° instead of the published 270° ard the inbound track was about 075° instead of the published 990° . Winds aloft were not of sufficient velocity to account for these offsets, but the inaccuracy might be explained by the first officer intentionally lessening the outbound heading of the procedure turn, since she thought she was already west of course and needed to modify the procedure turn so as not to travel too far westbound before turning back to intercept the localizer course. However, the inbound track of the procedure turn was also about 15° to the left of the desired course. Analysis of the radar indicates that the groundspeed on the inbound leg of the procedure turn was 180 knots, suggesting that approach flaps may not have been lowered. According to company policy, 30° of flaps are lowered at 140 knots, although the limit speed was 182 knots for 30° of flaps.

There is another possible explanation for the apparent deviation from the outbound ILS course and the imprecise headings flown during the procedure turn. Flight 1517 tracked directly to STAUT, but immediately after passing STAUT the track turned

^{18/} On a localizer backcourse, normal sensing gives the pilot a reverse indication of the correct direction in which to fly for course guidance, so that the pilot must fly in the opposite direction of that indicated on the CDI. Some aircraft are equipped with a backcourse switch which compensates for this apparent error, often called "reverse sensing." N339HA was not equipped with such a switch.

left (east) of the localizer. Once the airplane was outbound from STAUT, if the first officer was flying headings only, rather than receiving guidance from either I-SHD the MOL VCR, or STAUT, then gyroscopic precession of the heading indicator might explain the observed track of the airplane. If these deviations from the published courses are attributed to gyroscopic precession, it would be concluded that the first officer was not navigating on the ILS, but was flying indicated headings throughout the outbound and procedure turn portions of the approach. Furthermore, if the first officer was referring strictly to the heading indicator, she might not heve noticed that she had passed through the localizer two times (if she were tuned to I-SHD.) If she was using the MOL VDR 045° rsdiei, there would have been no indications of localizer crossings. Gyroscopic precession would not be of significance while the airplane was tracking the MOL VOR on V143 or flying directly to STAUT using the ADF.

After completing the procedure turn, the first officer might then have referred once again to her VHF display which, if set to the MOL VOR frequency with 045° in time OBS, would have resulted in flight 1517 being flown toward the 045° radial of the MOL VOR an? the accident site.

Whether the first officer flew the procedure turn using the VHF receiver (ILS), using the ADF, or using only heading indications from the heading indicator, flight 1517 apparently approached the MOL VCR 045° radial about 1014:19 because the communications from the captain indicate that he thought he was near or at the inbound localizer course at that time and was "turn inbound" at 1014:25. The flight's probable ground track combined with en average airplane ground speed of abut 140 knob3 would have placed time airplane in the vicinity of the 045° radial about the time the captain made these communications. (See figure 6.)

After the flightcrew intercepted what they thought was tine localizer course and turned inbound, they must have descended below the glideslope intercept altitude of 2,700 feet since they struck tine mountain et 2,400 feet, about 371 feet below its peak altitude and about 200 feet below a ridge in the flightpath of flight 1517. There are two possible explanations for the airplane crashing: at 2,400 feet along the 045° radial of the MOL VOR.

One explanation for the final phase of the flight is that the flightcrew flew along the 945° radial of MOL end allowed the airplane to drift down to 2,400 feet as they waited for passage *d* STAUT. Eventually, they became uncertain as to their location after noting a slow swing of the ADP needle, no marker beacon indication, and no glideslope indication. The captain's contact with ATC at 10:15:55 about being east of course supports such an explanation. Further, there would be e time delay after turning inbound on the localizer before the crew would have expected to receive the marker beacon or an ADF needle swing indicating passage of STAUT. Thus, once the crew intercepted the 045° radial of MOL, thinking it was the localizer, the crew would not have expected to receive <u>en</u> immediate indication that they had passed STAUT. Once the crew realized that sufficient time had passed for outer marker passage, either the captain or the first officer may have noted the ADF needle pointing toward the left wing. This would indicate that the pirplane was east of course and could account for the captain's inquiry to ATC. The flightcrew may have finally realized that they were not on the localizer course or, in response to the controller's suggestion that they execute a missed approach, they mag have initiated a climb to a minimum safe altitude. However, the airplane collided with the ground before it could begin a left turn to STAUT according to the missed approach instructions, since the airplane struck the trees in a wing's level fuselage attitude.



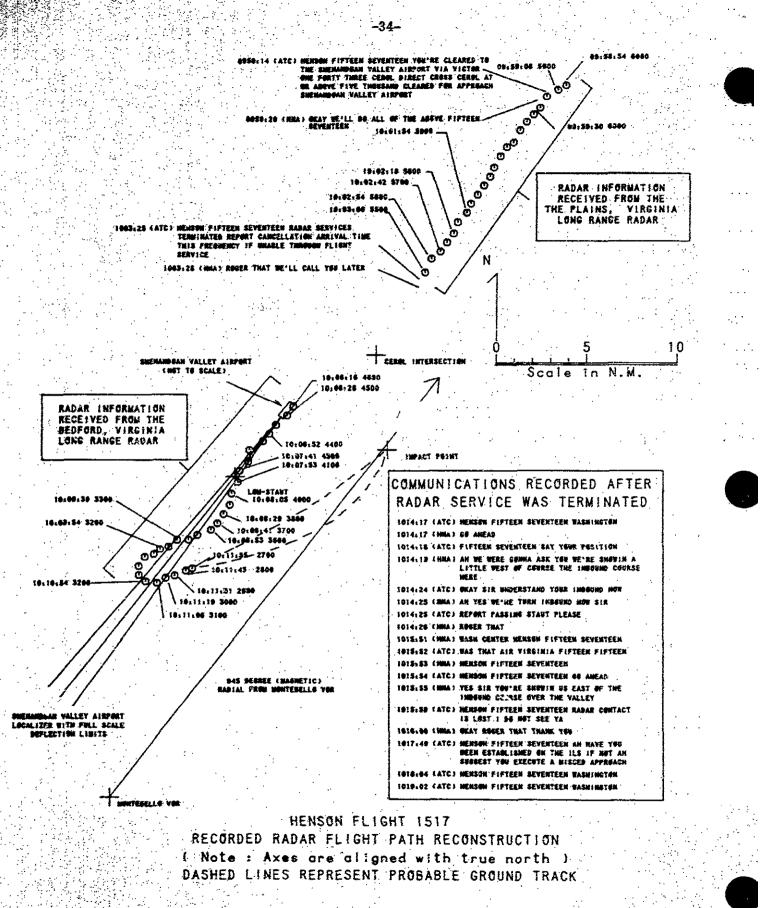


Figure 6.--Projected flightpath of flight 1517.

Another explanation is that the flightcrew believed that they had passed STAUT (the outer marker) and that, in the absence of a glideslope indication, they decided to execute a localizer-only approach although neither outer marker passage nor loss of glideslope was reported to XTC. Since the flight probably intercepted the 045° radial of MOL when the airplane was approximately abeam the STAUT NDB, \pm is possible that the flightcrew accepted the abeam indication on the ADF display as passage of the outer marker, even though the needle would have remained on the left and moved very slowly aft. At this time, they would have lowered their landing gear, turned OR the landing lights, and begun a descent to the localizer approach minimum descent altitude (MDA) of 1,620 feet. Although the absence of any glideslope indications should have alerted them to a problem, the reported weather conditions at SHD were well above the localizer-only landing criteria. Consequently, glideslope information would not have been important or needed to complete the approach and landing. However, since the weather in the mountains east of SHD probably was worse than the weather reported at SHD, they may have begun to execute a missed approach after arrival at MDA. In view of the fact that the airplane crashed with the gear and flaps up, which is the missed approach configuration, the accident could have occurred during the first moments of this missed approach attempt. The crew would have had about 1 minute 49 seconds from the time they acknowledged that they were not in radar contact until the controller suggested a missed approach to lower the gear, descend from 2,700 to 1,620 feet, then raise ?he flaps and sear, and climb back to 2,400 feet.

-35--

Regardless of what occurred after the flight intercepted the MOL 045° radial, the flightcrew did not detect their situation in sufficient time to take the appropriate action. This factor, as well as time other information regarding the conduct of the approach, suggests inadequate instrument flying techniques and procedures on the parts of both pilots, including a failure of the captain to adequately monitor the approach.

If the first officer was navigating off the MOL VOR, it is difficult to understand why the captain did not detect such a gross error. Furthermore, the conside-able time which had elapsed from the initiation of the procedure turn without localizer interception should have been an additional indication to the pilots, especially the captain, that appropriate remedial action was needed. Under Federal Aviation Regulations, being unsure of one's position in IMC would ceatainly qualify as an "urgency" condition, constituting an emergency and requiring timely action. Although the airplane's configuration a? the accident site suggests that s missed approach or a climb to e minimum safe altitude (if the flightcrew knew that they were not on the localizer course) nay have been in progress at the time of impact, either on the flightcrew's initiative or at the controller's suggestion, this action was delayed until it was too late to avoid ground impact.

The Safety Board believes that there are several human performance, as well as operational factors. which could help to explain how such errors may have been compounded and not detected by the pilots in sufficient time to execute a missed approach. These factors include training to "proficiency" in minimum time, the assignment of a new captain to fly with a new first officer, the limited experience of the first officer in multiengine airplanes and in instrument flying, time effects of a "noisy" cockpit (as reflected in the flight logs and as reported to her husband and roomate) documented dissatisfaction on the part of the first officer in communicating, the lack of en interphone system, the effect the proximity of the passengers to the cockpit had on crew communication, Henson's policy of providing en route and approach charts to the captain only, and several significant stress producing events in the lives of both pilots. The facts illustrate that this flightcrew were not sufficiently prepared to conduct safe instrument flight operations and that the management and oversight of this commuter airline was inadequate. The Safety Board believes that the shortcomings on the parts of Henson management and the FAA are among the underlying reasons for this accident.

2.9 Operational and Ruman Performance Klements

2.9.1 Flighterew Experience and Qualifications

The captain's entry level experience was 27 hours below the minimum total time desired by Henson (2,500 hours) at the time he was hired. His multiengine time was 58 hours below the desired time (500 hours), and his actual instrument time was at the minimum desired time of 75 hours. The first officer's entry level experience, as st ...ed on the day she was hired, exceeded by 1,200 hours the total time desired by Henson (2,000 hours) at the time she was hired. Her multiengine time was 347 hours below the desired time (500 hours) and her actual instrument time was at the minimum desired time of 75 hours. The Safety Board acknowledges that the flightcrew's experience (flight time) far exceeded that required by Federal Aviation Regulations To serve as pilot-in-command (PIC) of a multiengine airplane being operated as a commuter air carrier, a pilot must hold an airline transport pilot certificate, which requires a minimum of 1,500 hours of flight time, with appropriate category and class ratings. A second in command pilot (SIC), operating under 14 CFR 135, must hold a commercial pilot certificate, which requires a minimum of 250 hours of flight time, with appropriate category and class ratings and an instrument rating. (Appendix H contains excerpts from the relevant regulations.) However, the first officer had low time in operation of the Beech 99 and both pilots had limited time in their respective positions as captain and first officer. The Safety Board concludes that scheduling two pilots together, both of whom were relatively new to their positions, was a fact which permitted the errors to be made by the pilots, and which allowed the errors to go undetected. The captain was new to his duties as PIC and the first officer was not only new to her duties as SIC but came from a background consisting pimerily of single pilot operations.

Two earlier resumes submitted to Henson by the first officer, about 6 months and more before her employment by Henson, showed a total time of 3,224 hours with 550 hours of multiengine time and 264 hours of instrument time on the first and a total time of 2,950 hours with 150 hours of multiengine time and 160 hours of instrument time on the second. All three versions were in her personnel file at Henson Airlines. Her most recent logbook listed 5.7 hours of multi-engine flight time, which had culminated in the successful completion of a multiengine ATP checkride in February 1985. There were no cumulative totals of flight time in her most recent logbook (investigators were unable to locate and examine her previous logbooks), so it is impossible to precisely determine her flight experience, especially in multiengine airplanes, which ranged from 550 on her first resume to 154 when she was hired. Because the first officer appeared to be quite candid with instructors and line pilot: about her low multiengine time, the Safety Board concludes that the 154 hours entered on the form completed on the day of her employment is probably most nearly correct, and that the values submitted on earlier resumes may have been "inflated" to enhance her chances of employment.

Henson Airlines has experienced a rapidly increasing turnover rate among flight crewmembers in recent years with voluntary departures increasing from 5 percent of total pilots in 1981 to 28 percent in 1985. According to Henson's former Director of Airline Operations, the first officer's credentials would have looked good at the time she





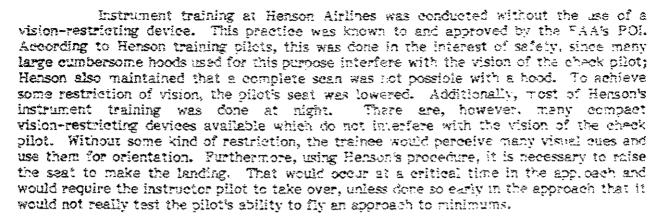
was hired, notwithstanding multiengine flight time of only 154 hours (assuming that is the correct figure), since she had more than 3,000 hours of total flight time, held an ATP certificate, and had experience as a charter pilot. However, the Safety Board believes that a careful examination of the quality of her flight time, which was primarily in single engine, single pilot operations, should have alerted Henson Airlines that this candidate might need a greater than average amount of training to bring her to the skill level desired for commuter operations or that Henson Airlines might have asked her to accumulate more multiengine and/or instrument flight time before hiring her to as a professional pilot to conduct air commerce.

Henson Airlines was not aware that the first officer had a record of two incidents and one personal injury accident at the time she was hired. The answer to a question regarding accidents, incidents, and violations on Henson's application form were omitted by the first officer. Henson's procedure was to submit a written request for accident and incident records to FAA Airman Records in Oklahuma City through the GADO in Baltimore, which took about 90 days. There are no records to indicate that this was done in the case of the first officer. (The information could have been obtained by telephone from Oklahoma City in a few hours.) Furthermore, the airline did not contact the firm which employed her at the time of the injury accident. These facts would suggest that Henson was less than prudent in screening and selecting candidates for pilot training.

2.9.2 Fighterew Training

Although Henson's classroom facilities were found to be adequate, the only training aids for the Beech 99 were slides and overhead transparencies. In ground school, the Beech 99 cockpit, instrument panel, and circuit breaker panels were presented in 35 milimeter slides and, before flight training, pilot candidates received briefings on the cockpit layout and instrumentation. No specific training was provided to address the differences in cockpit configurations of the various Beech 99 airplanes in the Henson fleet. The availability of a basic coch it mockup or a ground procedures trainer, either of which could have easily been fabricated by Henson, would have greatly increased the sludent's familiarity with the airplane's controls and systems before beginning flight training, especially considering that the pilots currently being hired tend to have less experience than previous new hires.

Major air carriers, pilot groups, and large aircraft manufacturers have been aware of the problems brought about by nonstandard cockpit displays and equipment. Over the years, the emphasis in Part 12? air carrier operations has been on achieving standardization of cockpits throughout a major air carrier's fleet, although not always successfully so. However, many commuter air carriers are confronted with the need to purchase airplanes for their operations as they become available from other operators within the general aviation community or from different airplane manufacturers which have different concepts of, and therefore, different solutions to, the human engineering problems presented in the design cl airplane cockpits. The Safety Board realizes that total standardization of an air carrier's fleet could present significant, if not prohibitive, economic penalties. Nevertheless, the Safety Board believes that the lack of cockpit standardization is a hazard to flight safety and must be addressed by the FAA and the commuter industry. The Safety Board believes that the FAA should alert its POIs of 14 CFR 135 operators to be aware of the potential bazards of nonstandard cockpit configurations and to encourage operators to include in their ground training the differences in their airplanes. Noting any critical differences in aircraft night also be made a part of the preflight checklist.



Instrument training should be conducted in a manner closely simulating actual instrument meteorological conditions. In the absence of an approved simulator or an advanced training device (ATD), training in the airplane should be conducted in a manner that will prevent pilots from obtaining visual cues. The practice at Henson Airlines allowed pilots who were receiving instruction or who were being tested to lower their seats rather than to use a vision restricting device. Since significant visual cues are provided to the pilot by peripheral vision, even if forward vision is somewhat rest. etcd by this practice, this type of training environment is inappropriate and cannot provide an adequate opportunity either to develop instrument flying skills or to demonstrate instrument flying proficiency. Because the POI was aware of and accepted this practice, the Safety Board believes that the FAA should advise POIs to review air carrier training programs to verify that instrument flight training and checks are conducted in a properly simulated manner. Where approved simulators or ATDs are not available, appropriate vision restricting devices should be required.

In its special study 19/ on commuter airline safety, the Safety Board noted:

... pilot training would benefit greatly from increased use of flight simulation. While the number of suitable simulators is limited, they are generally available at aircraft manufacturers' training locations. The Board believes that training at manufacturers' training facilities will provide the most up-to-date simulator flight training. The Board urges the FAA and the commuter industry to encourage the development of sufficient numbers and types of aircraft flight simulators needed to upgrade the quality and scope of commuter airline training.

The Safety Board believes that, with the increasingly rapid (urnover of flying personnel in the commuter industry, the need for the development of flight simulators is becoming increasingly more important so that the quality and scope of commuter sirline pilot training may be upgraded.

In part, at the instigation of the RAA, the FAA has initiated efforts through its Proposed Advisory Circular (AC) No. 120-XX, in proposing standards for the procedures and criteria for use and evaluation of alreraft flight simulators (ATDs) under 14 CFR 135. The Safety Board strongly supported the FAA's efforts in its letter dated

19/ For more detailed information, read Special Study "Commuter Airline Safety 1970-1979" (NTSB-AAS-80-1). May 23, 1986, and cautioned that "the use of Advanced Training Devices (ATD) only, may not result in improved regional airline pilot capabilities. Rather, the use of these devices must be augmented by a comprehensive training program for Part 135 operators."

The Safety Board urges the RAA to work with its membership in setting comprehensive industry training standards for initial and recurrent pilot training. Also, the Safety Board urges the FAA to expedite its program to introduce comprehensive standards on the use of aircraft flight simulators and to work with the industry in acquiring such training devices.

Henson provided only one set of approach and en route charts for its Beech 99 pilots. The approach chart was in the custody of the flying pilot, so the PIC on flight 1517 had no immediate reference to check the accuracy of the approach being conducted by the first officer.

The Safety Board believes that pilots at the controls should have their own set of pertinent navigational charts in their possession and accessible at all times. Also, if the nonflying pilots are to fulfill their duties in monitoring flight and navigation instruments, making radio calls, and calling out altitudes, it is necessary for those pilots also to have the continuous use of a set of charts. If a single chart has to be passed back and forth, or if one pilot has to move out of position to see a chart which is in the possession of the other pilot, confusion, poor flight monitoring, and inadequate cockpit coordination can occur. This would be especially true in the case of a pilot who was new to either position in the cockpit, as in the case of both pilots of flight 1517.

When both the captain and the first officer of flight 1517 received their flight training, Henson was permitted to train its pilots to "proficiency" in a minimum number of programmed hours of instruction. Since most instruction is given by company instructors and most check rides are given by company check airmen, "proficiency" is determined by the standard of the individual giving the instruction or the check ride. Although Henson's authority to train to "proficiency" was reseinded following this accident, it may be reinstated at any time by the POL. The POI stated that the rescission resulted from the rapid turnover of management, flight instructors, check airmen, and line captains; which caused a decrease in the quality of training. This was reflected by a 40 percent rate of failure in upgrade training in the DHC-8 in which he gave all of the checkrides. He also stated that it was increasingly difficult for Henson to retain qualified instructors and that they were required to perform line flying duties in addition to instructional duties.

The Safety Board believes that there should be a more objective standard for the minimum number of flight hours required to ensure an acceptable standard of professional competence for both captains and first officers of commuter air carriers operating under 14 CFR 135, and that a specific number of training hours should be required with more hours as an option if proficiency has not been reached when the prescribed number of hours had been completed. Under 14 CFR 121.424, pilots in command of turbopropeller powered airplaines, such as the Beech 99, are required to complete 15 hours of flight time and second in command pilots are required to complete 7 hours of flight time. (These hours may be reduced under 14 CFR 121.405.) Since those pilots flying for commuter air carriers operating, under 14 CFR 135 are generally less qualified and have fewer hours of flying time than those flying for air carriers operating under 14 CFR 121, it would seem reasonable to require at least an equal amount of training to serve as PIC and SIC of similarly powered airplanes. Referring to commuter airline pilots in general, the POI said that, "Now we are beginning to get to the bottom of the barrel so to speak, and that's part of the problem." Specifically, in regard to Henson Airlines' pilots, he steted that the quality of the current pilots was of 2 "different calibre [less qualified] than it had Seen until late 1983." Before that time, he considered that Henson Airlines was very stable with succession from one airplane to another and upgrade to captain moving at a slow pace. For instance, a Beech 99 captain who was upgraded to the Shorts 330 would probably serve as a first officer on that airplane for 6 months before being upgraded to captain. In contrast, the captain of flight 1517 had spent about 1 month as a first officer on the Beech 99 before being upgraded to captair.

2.9.3 Stressful Events in the Lives of the Crew

According to research conducted at the Naval Safety Center with naval aviators, recent marital engagements and recent cereer decisions are two major stressors which are frequently found in those who were causally involved in major aircraft mishaps. Because the captain had just become engaged to he married and was anticipating a job interview with Eastern Airlines, it is possible that his attention was affected by these significant events in his life and, as a result of these distractions, he failed to monitor the approach vigilantly.

The first officer was unable to live with her husband due to job requirements and aspired to a flying job based i Florida, where he lived. Her husband reported that she took e large pay cut to work for Henson and considered her per diem pay inadequate. Her roommate in Hagerstown suggested that she had postponed a visit to a doctor in Maryland because of the cost. Financial difficulties, which was cited as a third major stressor in the study of naval eviators, nay have caused stress in the first officer.

The first officer had several unresolved medical concerns. Her physician, whom she had visited 5 days before the accident, said that she reported taking birth control pills for the past 9 months in compliance with her prescription. However, her menses were not regular, and she had missed the last 2 months. Physicians have studied the relationship between stress end amenorrhea (missed menses: in college students where the phenomenon is most evident. A paper on menstruai disorders in college students, reported that "Stress, physical or emotional, is probably the most common cause of amenorrhea in adolescents or young adults. The stressful life style at the college campus due to higher levels of competition and increasing demands on training and education may cause "... amenorrhea...." 20/ A more recent article pointed out that "travel, change in climate or sleep habits, and mental distress all can affect menstrual regularity. If the stresses are great enough, the clinical condition of amenorrhea can be the result." 21/

The first officer's amenorrhea may well have resulted from the stressful environment associated with her recent employment and training as well as the necessary separation from her husband. At the 'rime of her visit to her physician, she had 'been working for Henson for 2 months, the same period of time during which she had been amenorrheic.

^{20/} Singh, K.B., "Menstrual Disorders in College Students," AM.J. Obste⁺. Gynecol., 144(1), 98-102, September 1, 1982.

 $[\]frac{21}{18}$ (4), 22-24, May 1984.

During the same visit to her physician, she reported a lump in her left breast and soreness in her left shoulder and chest. Although he did not perform a mammogram, the physician informed her that lumps, which he found in both breasts, were fibrocystic disease and probably not cancerous. However, without a mammogram and/or a biopsy of the tissue, a definitive diagnosis cannot be made. The first officer was instructed in breast self-examination and asked to return in 3 months for a followup visit. It is likely that she was concerned about the fibrocystic disease and its possible link to cancer since her mother had died of breast cancer at age 47, placing the first officer at a much higher risk for breast cancer than someone with no family history of the disease.

The first officer's physician said that she reported taking diethylpropion, a diet drug, in order to stay awake. Toxicological examination of postaccident samples revealed evidence of a therapeutic dosage. FAA and Safety Board experts agreed that this probably had no greater effect upon her flying than consuming 5 to 6 cups of coffee. However, the manager of the FAA's Aeromedical Standards Livision of the Office of Aviation Medicine said that taking the drug to stay awake while flying raised a "red flag," suggesting other problems, such as some type of sleep discreder or disturbance of an emotional or physical nature. Her roommate reported that the first officer had difficulty sleeping when she was away on overnight layovers. However, she slept in her apartment the night before the accident. In any event, both birth control pills and the diet drug should have been noted on her application for a medical certificate and were not. Any one of these problems, or all of them in combination, may have affected the first officer's concentration on the day of the accident.

The FAA's Forensic Toxicological Research Unit in Oklahoma City did not detect diethylpropion in the first officer's blocd, which was detected by the Bureau of Forensic Science of the Commonwe ...th of Virginia and the Center for Human Toxicology in Salt Lake City, Utah. Its failure to detect light drugs at therapeutic levels remain a concern of the Safety Board.

In its report of the March 30, 1983, accident involving a Gates Learjet Model 25 at Newark International Airport, <u>22</u>/ the Safety Board stated, in part:

> The use of both licit and illicit drugs by pilots is a major concern in aviation safety because of the critical skills required of pilots and the adverse effects of such drugs. Similarly, the physiological and/or psychological effects on pilot performance of such drugs are not clearly defined and are not well publicized to the flying community. Although some research has been conducted in this area, the need exists to collate available data and to institute additional research in drug involvement in aircraft accidents and the potential effects of such drugs on pilot performance. The Safety Board's difficulty during this investigation in obtaining definitive data, both quantitative and qualitative, regarding toxicological analyses and the resultant behavioral effects of such drugs indicates a need for research to develop scientific data on this subject. From such data, the potential drug problems in aviation could be assessed.



^{22/} Aircraft Accident Report--"Central Airlines Flight 27, Hughes Charter Air Gates Learjet Model 25 (N51CA) Newark International Airport, Newark, New Jersey, March 30, 1983" (NTSB/AAR-84/11).

The Safety Board believes that information on the effects of various drugs should be collected in the aviation mode because of the critical nature of pilot performance requirements and task complexity. The information that is collected should be used to develop guidelines end cautionary material for pilots on the use of both licit and illicit drugs before and daring flight operations.

+ * *

Many toxicology laboratories, including FAA's laboratory (CAMI), do not necessarily test for presence of therapeutic levels of licit drugs unless a specific request is made based on the finding of a prescription bottle or other indication of use of a particular drug by a pilot. Drug screens generally are designed only to detect abnormal (lethal or incapacitating) levels of licit drugs, and only the presence of illicit drugs. Additionally, the relationship of therapeutic levels of licit drugs and performance should he examined with a view toward providing guidelines to pilots and improving toxicological test procedures.

As a result of its investigation, the SafetyBoard recommended that Me FAA:

A-84-9'

Establish at the Civil Aeromedical Institute the capability to perform state-of-t'ne-art toxicological tests on the blood, urine, and tissue of pilots involved in fatal accidents to determine the levels of both licit and illicit drugs at both therapeutic and abnormal levels.

A-82-94

Review the research and literature or the potential effects on pilot performance of both licit and illicit drugs, in both therspeutic and abnormal levels, and use that to develop and actively disseminate to pilots usable guidelines on potential drug interactions with piloting ability.

Regarding Safety Recommendation A-84-93? the FAA replied on January 13, 1986, that the Civil Aeromedical Institute (CAMI) had increase< its screening capability with a "sensitive drug-class-selective immunochemical technique (specifically Emit or Enzyme Multiplied Immunoassay Technique) applied to wine." Confirmation of presumptive positive results would be performed by a contractor using a differential technique until CAMI could purchase the appropriate equipment.

As a result of the FAA's response, the Safety Board reclassified the status of Safety Recommendation A-34-93 from "Open-Unacceptable Action" to "Open-Acceptable Action" with the provision ?hat "additional information as to the detection of licit drugs and the level of detection now at CAMI" should include the detection of substances at the therapeutic level.

The Emit screening equipment was not in use at CAMI a the time of the Henson accident. However, a representative of the company which markets Emit stated that its equipment is not capable of detecting the level of diethylpropion by/rochloride



(an amphetamine-like drug) which was found by the Bureau of Forensic Science of the Commonwealth of Virginia in the first officer's blood (.04 micrograms per milliliter). The company's Emit test for drugs of abuse is only capable of detecting amphetamines in urine, not in blood or serum. The level at which the Emit general amphetaime screen is capable of detecting diethylpropion is 850 micrograms per milliliter in urine, which is far in excess of the expected therapeutic level.

While this new screening equipment may be valuable in some applications, it clearly could not have successfully detected the drug of interest in this investigation. Further, samples of urine are not always available for testing, as was the case with the captain in this accident. Emit serum (blood) screening is limited to barbituretes, benzodiazepines, ethyl alcohol, phencyclidine, and tricyclic antidepressants.

In a January 3_{\pm} , 1986, letter, the FAA stated that the outside contractor will only be used for confirmation of presumptive positive results. Consequently, it is likely that, with its current screening capabilities, CAMI will continue to be unable to detect some drugs in urine and blood samples.

The Safety Board urges the FAA to revise its screening techniques to include the capability to detect both the therapeutic and abnormal levels of licit and illicit drugs in urine and serum or whole blood. Based upon this investigation, Safety Recommendation A-84-93 has been reclassified as "Open-Unacceptable Action."

Although the Henson Operating Vanual clearly states the company guidelines on drug use while on duty, the first officer apparently did not comprehend the potentially serious side effects of the diet drug. The Safety Board believes a drug handbook, as recommended in Safety Recommendation A-84-94, may convey this message more forcefully than company guidelines and would reinforce and complement those guidelines. Safety recommendation A-84-94 currently is classified as "Closed-Unacceptable Action."

2.9.4 Cockpit Coordination

The captain had been flying in his position for about a month and the first officer had been flying in her position for about 5 weeks. The captain had conducted six instrument approaches as a Beech 99 captain, and the first officer had conducted 23 instrument approaches as Beech 99 first officer. Their training flights and ICE flights reflect minimum flight time in IMC. They had flown together on two occasions before the accident flight but had conducted no instrument approaches on those days and had not flown into SHD. On the day of the accident, they had successfully executed three instrument approaches. However, considering the brief amount of time devoted to cockpit coordination and the first officer's lack of experience in two pilot operations, Henson's procedures may not have been learned as thoroughly as may have been desired or expected by the company.

As a result of its investigation of the January 20, 1981, accident involving Cascade Airways, the Safety Board recommended that the FAA:

A-81-75

Establish for aircraft used in commercial operation the maximum cockpit noise levels which will permit adequate direct voice communication between flight crewmembers under all operating conditions.







A-81-76

Recire the installation and use of crew interphone systems in the cockpits of those aircraft in which noise levels reach or exceed the maximum level established for adequate direct voice communication between flight prewmembers under all operating conditions.

Safety Recommendations A-81-75 and A-81-76 were classified as "Open-Acceptable Alternative Action," pending the development of an AC by the FAA regarding the measurement and analysis of cockpit noise and remedies to improve communications in cockpits with high noise levels. The AC was scheduled for May 1986, but has not yet become available, and there have been no steps taken to implement the retrofitting of airplanes which exceed allowable noise levels with interphones. Furthermore, as a result of this accident, the Safety Board no longer believes that an AC is acceptable as an alternative action. The Board believes that excessive Beech 99 cockpit noise levels precluded effective oral communication and contributed to a reduction in communications between the flighterew in this accident. Consequently, the noise levels interfered with proper and timely crew coordination.

In a full-mission simulation study conducted at the National Aeronautics and Space Administration, researchers found that "when more information was transferred regarding aspects of flight status, few errors appeared which were related to systems operations (e.g., ... misreading and missetting of instruments...Overall, there was a tendency for crews who did not perform as well to communicate less--a finding which underscores the importance of the information transfer process." $\underline{23}$ /

The Safety Board agrees with this assessment. Consequently, the Safety Board finds that the FAA's proposal to issue an AC on cockpit noise levels is no longer an acceptable response to Safety Recommendations A-81-75 and -76, although it still believes the issuance of the AC to be an appropriate action. Therefore, the Board has classified Safety Recommendations A-81-75 and -76 as "Closed-Unacceptable Action/Superseded," and it has issued two new recommendations to the FAA based on the maximum cockpit noise level of 78 PSIL recommended in the FAA contract report. The Safety Board believes also that the FAA should not allow flights to be dispatched without a functioning interphone system. Therefore, the Board believes that the interphone system, when installed, should be removed ...om the Master Minimum Equipment List.

A crew interphone system would facilitate the exchange of unambiguous information under normal or abnormal flight conditions while at the same time it would preclude alarming the passengers who might misinterpret crew conversations even under normal flight conditions. An additional penefit of a crew interphone is to permit the continuation of on-the-job training for new first officers who may be unfamiliar with the airplane or with company procedures.

While it is not possible to assess the quality of flight 1517's crew coordination or communications in the absence of a CVR, it is not likely that the crew would have been able to discuss and agree that they were unsure of the airplane's location without having to shout and without the possibility that passengers could overhear their conversation. If an interphone had been available, such a discussion could have taken place without

23/ Foushee, H.C. and Menos, K.L. "Cockpit Communications Patterns and the Performance of Flight Crews," ISASI Forum, Spring 1981, pp. 19-20.



disrupting flying duties and in privacy, thereby making it more probable that it would have occurred. The Safety Board concludes that the lack of an interphone system was a contributing factor in this accident.

Considering that both the captain and the first officer were relatively inexperienced in their respective positions, the division of cockrit duties between the flying pilot and the nonflying pilot may not have gone as smoothly or as quickly as it might have if one or both had been more experienced. Training in crew coordination consisted of a video-taped program on cockpit resource management, and any further information or assertiveness training was covered by the flight instructor or the IOE check airman which, in the absence of any guidelines, would vary considerably with the instructor or check airman. In any event, considering the time frame within which training was accomplished, there would have been insufficient time to teach and to confirm that adequate coordination procedures were understood. This would place a heavy reliance on cockpit coordination being learned on the job.

The coordination problem would be magnified by a noisy cockpit and the difficulty in hearing and being heard. Further, the need for cautious communications between the pilots because the passengers can hear what is said, IMC, and a flying pilot who is reputed to be behind the airplane in instrument flying, would result in delays in making almost every decision.

The Safety Board is aware of the rapid turnover of the pilot population of commuter airlines and the fact that it has become necessary to hire pilots with fewer qualifications than was previously the case.

The Safety Board believes that inadequate cockpit coordination, resulting from having two pilots who are both inexperienced in their positions, could explain, in part, the otherwise inexplicable navigational error by these pilots, and this factor was causal in the accident. Consequently, the Safety Board believes that the FAA should caution commuter airlines against scheduling two inexperienced (in the position, in total time, instrument time, time in class, or time in type) pilots for the same flight.

However, the Safety Board notes that, at the time of the accident, the captain's total time and experience far exceeded both the FAA and Henson's minimum requirements and, although he had only accumulated a little more than 100 hours of PIC time in the Beech 99, he had spent about a year as a first officer with Henson Airlines and should have been acutely aware of his monitoring function in a two-pilot operation in which a new first officer was making an approach in instrument meteorological conditions.

2.10 Summary of the Navigational Error

In summary, the Safety Board was unable to determine conclusively the precise reason(s) for the navigational error leading to this accident in the absence of evidence which would have been provided by a CVR and/or FDR. However, the Safety Board believes that there is sufficient evidence to conclude that there was an error in navigation and a failure to monitor the flight instruments properly. The most credible explanation for the observed track flown by the airplane, the language of the recorded transmissions, and the location of the wreckage is that the flightcrew was navigating off the Montebello VOR 045° radial instead of the Shenandoah ILS. The available facts do not support any other reasonable scenario, since the Safety Board concludes that the flightcrew was navigating by information available to them in the cockpit and no facility, other than the Montebello VOR, was capable of presenting information which would lead the airplane to the accident site on a magnetic course of 45°.

Further, the communications by the captain to ATC at 1014:19 and 1014:25, the time at which the extended ground track of flight 1517 would have been approaching the MCL VOR 045° radial, that the flightcrew was turning inbound, is additional evidence to support the hypothesis that the crew was navigating off the MOL VOR. Of course, there are several factors which should have discouraged the flightersw from the inadvertent use of the MOL VOR 045° radial: a "FROM" indication rather than a "TO" indication on the OBS, the incorrect aural identification on any incorrectly tuned VHF navization radios, a glideslope "flag" on all incorrectly tuned VHF navigation radios, an ADF needle indicating that the airplane was east of course, and an excessive amount of elapsed time without intercepting the localizer. On the other hand, the flightcrews' qualifications, training, and experience which, in combination, left them poorly prepared for instrument flying, as well as several human performance factors, probably resulted in their failure to detect these errors and in their failure to monitor adequately the approach. The Safety Board concludes that the evidence is sufficient to determine that the accident probably was caused by the inadvertent use of the MOL VOR 045° for navigation.

2.11 FAA Surveillance

Surveillance of Henson's 14 CFR 135 operations by the FAA had been sharply curtailed since April 1985 when the airline introduced the deHavilland DHC-8 to its fleet.

The POI was fully aware of, and approved Henson's policy of conducting instrument training without the use of a view-limiting device. He stated that he was not concerned with the first officer flying approaches by reference to CBS and ADF displays on the left side of the captain's instrument panel, which is contrary to 14 CFR 23.1321(a). 24/ However, the fact that he had flown 3,000 hours as PIC in the Beech 99 may have affected his assessment of this arrangement. A pilot, such as the first officer, with minimum multiengine time and minimum instrument time could find the parallax, which this configuration presented, to be a significant problem, and could find it difficult to adjust his or her scan to include an instrument outside the normal scanning range.

The POI was fully aware that Henson's training standard for the ILS was a one-dot deflection and the line flying standard was a full scale deflection. He stated that he did not have the authority to impose a higher standard on the airline than is required by Federal regulation, although the airline could impose a higher standard upon itself. He based his opinion on the requirements of the instrument Pilot Flight Test Guide (AC-61-56A). The POI indicated that he would be very uncomfortable with that standard and that failure to correct before a full scale deflection would be sufficient to fail a candidate on a checkride.

The Safety Board's investigation revealed that there is no Federal regulation shich addresses the allowable amount of deviation of a glideslope or localizer needle on the pilot's OBS display. According to the FAA, flight test guides provide the only suggested guidelines for a PCFs approval of an airline's operations. Since an Airline Transport Pilot Certificate is required to serve as PIC on multiengine airplanes operated by commuter air carriers, and since the flight test guide is the only stardard available to the POI, it would seem to follow that this is the standard which should be adhered to in a





^{24/} Each flight navigation and powerplant instrument for use by any pilot must be plainly visible to him from his station with the minimum practicable deviation from his normal position and line of vision when he is looking forward along the flightpath.

commuter airline's training, check rides, and line flying. The standard found in the Airline Transport Pilot Flight Test Guide (AC 61-77) is a "one dot" deviation. The Safety Board believes that the FAA should bring this standard to the attention of all POIs of commuter air carriers and incorporate it into FAA Order No. 8430.1D, Air Carrier Inspector's Handbook, Part 135.

The Safety Board concludes that increased FAA surveillance might have disclosed the improper radio installations at an earlier date. It would certainly have allowed more recent and more frequent surveillance of Henson's Beech 99 initial and recurrent training, since most of the POFs time was consumed with preparations to place a new airplane on the line. The Safety Board believes that the FAA should give priority to the quality and quantity of surveillance activities. One procedure to assure this might be to provide additional staffing on a temporary basis when airlines are involved in changes which require the full time attention of the only inspector, such as the addition of new aircraft.

The Safety Board appreciates the latest efforts of the FAA to alleviate substandard surveillance problems of the commuter airline industry. In February 1984, the FAA embarked upon an in-depth review of the entire flight standards inspection system. According to the FAA, the review, entitled project SAFE (Safety Activity Functional Evaluation), encompassed a forecast of aviation activity under deregulation, the National Air Transportation Inspections (NATI-I and II), the General Aviation Safety Audit (GASA), and an evaluation of existing regulations, directives, programs, studies, and reports concerning flight standards inspection programs. The elements of the flight standards system, which received critical appraisal, included regulations, directives, work programs, program management information, industry safety findings, evaluation programs, budget, resources, position descriptions, classifications, hiring practices, career development, training, and supervisory evaluation. Deficiencies identified by project SAFE have been addressed in an implementation plan with a blueprint for short-term and long-range changes. The FAA has set targets in its implementation plan to update each part of the flight standards system by fiscal year (FY) 1988 and, by FY 1989, to standardize and integrate the parts into an automated, interactive system for updating and documenting FAA performance.

However, the SAFE program, which is in its infancy, will require a considerable period of time before measurable benefits can be derived and validated. The Safety Board believes that the continued dynamic growth of the commuter industry and these latest accident findings warrant the development of more timely interim procedures and guidelines which will allow for continued surveillance of commuter air carriers during periods when the POI is unable to fulfill those duties because of other work demands.

212 Survival Factors

Considering the inaccessible and heavily forested terrain in which the accident occurred, the emergency response was considered to be adequate, both in terms of the search efforts conducted and in the determination of the need for medical care. Because a livable cabin volume was not maintained and because the impact injuries were 'severe, the Safety Board concludes that this was not a survivable accident. The conclusion that the occupants died from impact forces is substantiated by the relatively low levels of carboxyhemoglobin levels found in the blood of those occupants for whom valid toxicological measurements could be obtained. Smoke inhalation during a ground f i i would have resulted in higher levels of carboxyhemoglobin.

213 Cocipit Voice Recorder and Flight Data Recorder

The Safety Board believes that the facts and circumstances of this accident further illustrate the need for a requirement that FDRs and CVRs be installed in multiengine, turbine-powered, fixed-winged airplanes. Recorded flight parameters and CVR conversation would have provided significant factual information regarding the cause of this accident and thus provide the means for determining the proper remedial action needed to prevent recurrence.

As a result of its investigation of an airplane crash at Felt, Oklahoma on October 1, 1981, 25/ the Safety Board recommended that the FAA:

A-82-107

Require that all multiengine, turbine-powered, fixed-wing aircraft certificated to carry six or more passengers manufactured on or after a specified date, in any type of operation not currently requires by 14 CFR 121.343, 122.359, end 135.151 to have a cockpit voice recorder and/or a flight data recorder, be prewired to accept a "general aviation" cockpit voice recorder (if also certificated for two-pilot operation) with at least one channel for voice communications transmitted from or received in the aircraft by radio, and one channel for audio signals from \mathbf{E} cockpit area microphone, and a "general aviation" flight data recorder to record sufficient data parameters to determine the information in Table I as a function of time.

A-82-109

Require that "general aviation" cockpit voice recorders (on aircraft certificated for two-pilot operation) and flight data recorders be installed when they become commercially available as standard equipment in all multiengine, turbine-powered fixed-wing aircraf! and rotorcraft certificated to carry six or more passengers manufactured on or after a specified date, in any type of operation not currently required by E4 CFR 121.343, 121.359, 135.251, and 127.127 to have a cockpit voice recorder and/or a flight data recorder.

A-82-ill3

Require that "general aviation" cockpit voice recorders be installed as soon as they are commercially available in all multiengine, turbine-powered aircraft (both airplanes and rotorcraft), which are currently in service, which are certificated to carry six or more passengers and which ere required by their certificate to have two pilots, in any type of operation not currently required by 14 CFR 121.359, 135.151, and 127.127 to have a cockpit voice recorder. The cockpit voice recorders should have at feast one channel reserved for voice communications transmitted from or received in the aircraft by radio, and one channel reserved for audio signals from a cockpit area microphone.

25/ Aircraft Accident Report—"Sky Train Air, Inc., Gates Learjet 24, N44CJ, Felt, Oklahoma, October 1, 1381" (NTSE/AAR-82/4).









<u>A-82-111</u>

Require that "general aviation" flight data recorders be installed as soon as they are commercially available in all multiengine, turbojet airplanes which are currently in service, which are certificated to carry six or more passengers in any type of operation not currently required by 14 CFR 121.343 to have a flight data recorder. Require recording of sufficient parameters to determine the following information as a function of time for ranges, accuracies, etc.):

altitude indicated airspeed magnetic heading radio transmitter keying pitch attitude roll attitude vertical acceleration longitudinal acceleration stabilizer trim position or pitch control position.

Although the Safety Board is encouraged by the FAA's notice of proposed rule making (NPRM) concerning CVRs on newly manufactured multiengine, turbine-powered, fixed-wing aircraft operating under 14 CFR 135, it is concerned that a final rule has yet to be issued. Therefore, the Safety Board urges the FAA to expedite its implementation. Further, the Safety Board believes that the matter of prewiring newly manufactured aircraft, as defined in Safety Recommendation A-82-107, for eventual acceptance of a general aviation flight data and cockpit voice recorder retrofit, has been neglected. The Safety Board also reiterates Safety Recommendations A-82-109 through -111. Until further action is taken, those recommendations are being held in an "Open-Unacceptable Action" status.

The Safety Board believes that a CVR would not only have been a valuable tool in analyzing this accident to determine why it occurred, but that it would be a positive force in developing measures to prevent similar accidents in the future. Until the FAA requires the installation or airlines voluntarily install CVRs, similar accidents may occur and important preventive measures will go undetected.

2.14 Ground Proximity Warning System

As a result of this and two other approach phase accidents involving scheduled domestic passenger commuter flights operating under 14 CFR 135, which occurred between August 1985 and March 1986, and in which 25 persons were fatally injured, <u>26</u>/ the Safety Board believes that the time has come for the FAA and the commuter airline industry to address the installation of ground proximity warning systems (GPWS) aboard those aircraft commonly used by the commuter airlines for the commercial transport of 30 or fewer passengers. While Henson flight 1517 was flying toward rapidly rising terrain,

26/ Aircraft Accident Reports—"Bar Harbor Airlines Flight 1809, Beech BK-99, N300WP, Auburn-Lewiston Municipal Airport, Auburn, Maine, August 25, 1985" (NTSB/AAR-86/06); and Simmons Airlines, Embraer EMB-110P1, N1356P, Alpena, Michigan, March 13, 1986 (currently under investigation).





it failed to clear a Hall Mountain ridge by only about 200 feet. A ground proximity warning device to monitor height above the ground may have been sufficient to direct the flightcrews attention to the possibility of ground contact in time to avoid an accident.

-50-

As an example of the terrain protection afforded by GPWS systems, the Safety Board examined the alerting features of a GPWS manufacturer and applied these specifications to the three accident scenarios (i.e., flightpaths). In the case of the Henson accident, the manufacturer's standard GPWS would have activated approximately 29 seconds before impact with a "terrain" warning. (See figures 7 and 8.) The same GPWS would have activated at least 10 seconds—and possibly as much as 17 seconds—before impact in both the Bar Harbor and Simmons Airlines accidents.

A GPWS or similar device requires the installation of a radio altimeter, a transceiver, an indicator, an antenna, and a voice box. Presently, there is no requirement for a radio altimeter in turbine powered multiengine airplanes carrying 30 or fewer passengers. Because of the relatively high costs associated with this equipment, the protection of a ground proximity warning device is not provided in most airplanes in the commuter fleet. Although installation costs were previously prohibitive for both the radio altimeter and the GPWS on small airplanes, the state-of-the-art of both the commuter industry and ground proximity warning devices have progressed to the point that newly manufactured airplanes used in the commuter industry should be required to have such equipment, and consideration should be given to retrofitting older airplanes on a priority basis. The RAA documented about 1,745 such airplanes in the entire commuter fleet in 1985. That number has increased from 1_s047 since deregulation in 1978 and is forecast to reach 2,300 aircraft in 1995. There are now about 179 commuter air carriers operating under 14 CFR 135. The cost of the equipment and installation of a ground proximity warning device is estimated at under \$10,900.

3. CONCLUSIONS

3.1 Findings

5.

7.

1. There was no evidence of an in-flight structural failure or malfunction before contact with the frees, and all structural separations examined were the result of overload.

- 2. There was no evidence of a powerplant malfunction.
- 3. Propeller blade impact angle marks were consistent with operation in the low pitch (approach power) regime.
- 4. There was no evidence of any pre-impact failure or malfunction of the airplane's electrical, flight control, instrument, or navigation systems.
- 5. Maintenance records revealed no recent maintenance or open maintenance discrepancies which may have contributed to this accident.

The radio installations on the right sides of the instrument panels in Henson's Beech 99s were nonstandard and, in the accident airplane, the installation was not FAA approved.

Two VHF navigation radio displays and one ADF display installed on the left side of the captain's instrument panel were not in a suitable location for use by the first officer in the execution of an instrument approach.



it failed to clear a Hall Mountain ridge by only about 200 feet. A ground proximity warning device to monitor height above the ground may have been sufficient to direct the flightcrews' attention to the possibility of ground contact in time to avoid an accident.

As an example of the terrain protection afforded by GPWS systems, the Safety Board examined the alerting features of a GPWS manufacturer and applied these specifications to the three accident scenarios (i.e., flightpaths). In the case of the Henson accident, the manufacturer's standard GPWS would have activated approximately 29 seconds before impact with a "terrain" warning. (See figures 7 and 8.) The same GPWS would have activated at least 10 seconds—and possibly as much as 17 seconds—before impact in both the Bar Harbor and Simmons Airlines accidents.

A GPWS or similar device requires the installation of a radio altimeter, a transceiver, an indicator, an antenna, and a voice box. Presently, there is no requirement for a radio altimeter in turbine powered multilengine airplanes carrying 30 or fewer passengers. Because of the relatively high costs associated with this equipment, the protection of a ground proximity warning device is not provided in most airplanes in the commuter fleet. Although installation costs were previously prohibitive for both the radio altimeter and the GPWS on small airplanes, the state-of-the-art of both the commuter industry and ground proximity warning devices have progressed to the point that newly manufactured airplanes used in the commuter industry should be required to have such equipment, and consideration should be given to retrofitting older airplanes on a priority basis. The RAA documented about 1,745 such airplanes in the entire commuter fleet in 1985. That number has increased from 1,047 since deregulation in 1978 and is forecast to reach 2,300 aircraft in 1995. There are now about 179 commuter air carriers operating under 14 CFR 135. The cost of the equipment and installation of a ground proximity warning device is estimated at under \$10,000.

3. CONCLUSIONS

3.1 Findings

- 1. There was no evidence of an in-flight structural failure or malfunction before contact with the trees, and all structura' separations examined were the result of overload.
- 2. There was no evidence of a powerplant malfunction.
- 3. Propeller blade impact angle marks were consistent with operation in the low pitch (approach power) regime.
- 4. There was no evidence of any pre-impact failure or malfunction of the airplane's electrical, flight control, instrument, or navigation systems.
- 5. Maintenance records revealed no recent maintenance or open maintenance discrepancies which may have contributed to this accident.
- 6. The radio installations on the right sides of the instrument penels in Henson's Beech 99s were nonstandard and, in the accident airplane, the installation was not FAA approved.
- 7. Two VHF navigation radio displays and one ADF display installed on the left side of the captain's instrument panel were not in a suitable location for use by the first officer in the execution of an instrument approach.

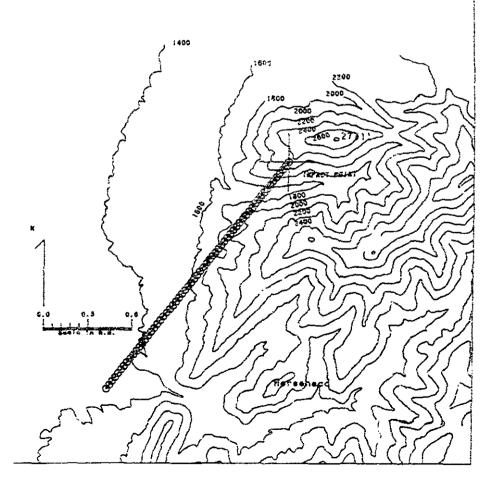


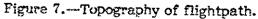
NATIONAL TRANSPORTATION SAFETY BOARD BUREAU OF TECHNOLOGY WASHINGTON, D.C. ESTIMATED GROUND TRACK FOR THE LAST MINUTE OF FLIGHT EACH CONTOUR LINE REPRESENTS AN ELEVATION CHANGE OF 200 FEET

-si-

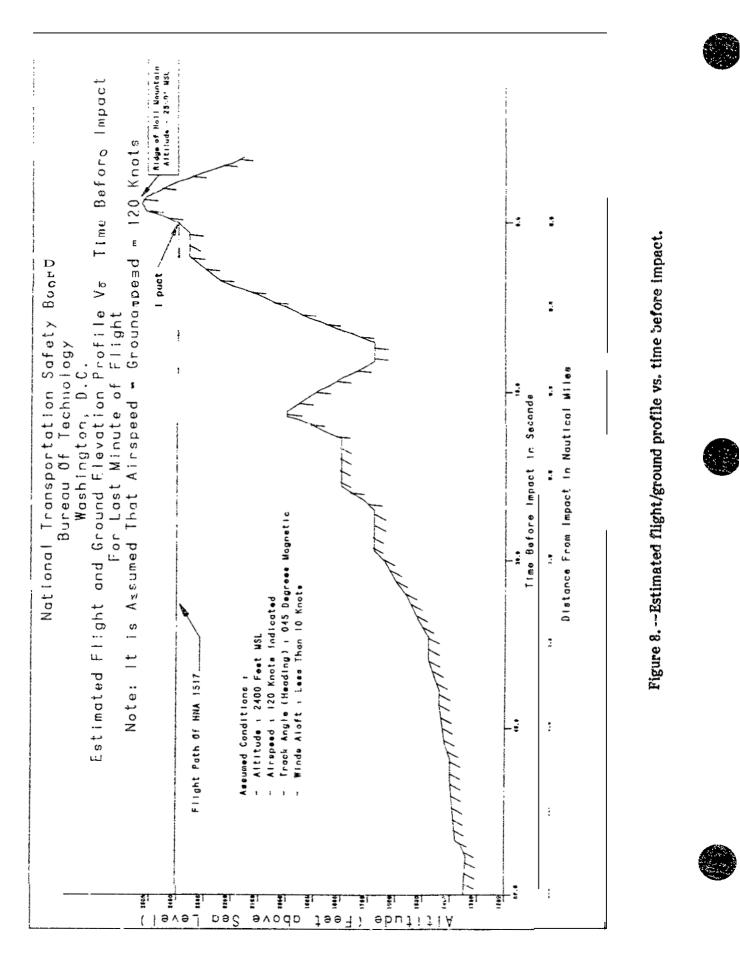
-

Assumed Sonditions : - Altitude : 2400 Feet MSL - Alrapeed : 120 Knote Indicated - Trace Angle (Heading) : 045 Degrees Magnetic - Winds Aloft : Less Than 10 Knote











8. A postaccident examination of the navigation radios was not conclusive regarding the frequencies selected before impact.

-53-

- 9. At the time of the accident, instrument meteorological conditions in the area of the accident existed from the cloud bases at about 2,000 feet m.s.l. to the cloud tops at about 5,000 feet m.s.l.
- 10. At the time of the accident, there was no significant windshear and no turbulence, other than light chop, in the accident area.
- 11. Weather conditions on the approach into SHD were probably slightly worse than the surface observations taken at the airport.
- 12. Airframe icing was not a factor in the accident.
- 13. There were no reported outages of the ILS at the time of the landing approach and the facility was found to be operating within tolerances prescribed by the FAA.
- 14. The air traffic controller was properly certificated and medically qualified to perform his duties and all ATC procedures were accomplished in accordance with FAA Handbook 7110.65.
- 15. The ground track of the airplane outbound from STAUT and continuing to the end of the radar recording was imprecise with respect to the published procedures.
- 16. At two points in the approach after the airplane was out of radar contact, the captain asked the air traffic controller for help in determining the airplane's position.
- 17. The airplane never intercepted the true localizer and descended below the procedure turn altitude before it intercepted the Montebello VOR 045° radial and below the glideslope intercept altitude and/or the final approach fix crossing altitude (in the event they were attempting a localizer-only approach).
- 18. The flightcrew did not report passing STAUT, the final approach fix.
- 19. There is sufficient evidence to suggest that the flightcrew was navigating off the Montebello VOR 045° radial rather than the Shenandoeh ILS.
- 20. The flightcrew was currently certificated and met all existing requirements of the Federal Aviation Regulations and the company to conduct the flight.
- 21. Because of the rapid turnover and the reduction of minimum experience required of Henson's entry level pilots, the qualifications of flightcrews were lower than in the recent past.
- 22. The first officer had low time in the operation of the Beech 99, and both pilots had limited time in their respective positions as captain and first officer.

- 23. Henson was not thorough in its selection and screening of pilot candidates.
- 24. The quality of flight training at Henson was deficient and had been further degraded by the rapid turnover of instructors and check airmen, as well as management personnel.
- 25. Because of high cockpit noise levels and the absence of an interphone system, verbal communication was difficult in the cockpits of Henson's Beech 99s, and the pilots' conversation could be overheard by passengers.
- 26. The captain was experiencing some significant events in his life at the time of the accident which may have affected his performance.
- 27. The first officer had some financial concerns and some unresolved medical concerns which may have affected her performance.
- 28. A therapeutic dosage of diethylpropion was found in the blood of the first officer.
- 29. CAMI's forensic toxicology laboratory did not have adequate equipment to detect the diet drug in the first officer's blood.
- 30. During the 3 months before the accident, there was almost no FAA surveillance of Beech 99 operations at Henson due to the demands of a program to place a new airplane on the flight line.
- 31. The emergency response was adequate considering the inaccessible terrain in which the accident occurred and the lack of an ELT signal due to its destruction in the impact sequence.

3.2 Probable Cause

The National Transportation Safety Board determines that the probable cause of this accident was a navigational error by the flighterew resulting from their use of the incorrect navigational facility and their failure to adequately monitor the flight instruments. Factors which contributed to the flightcrew's errors were: the nonstandardized navigational radio systems installed in the airline's Beech 99 fleet; intracockpit communications difficulties associated with high ambient noise levels in the airplane; inadequate training of the pilots by the airline; the first officer's limited multiengine and instrument flying experience; the pilots' limited experience in their positions in the Beech 99; and stress-inducing events in the lives of the pilots. Also contributing to the accident was the inadequate surveillance of the airline by the Federal Aviation Administration which failed to detect the deficiencies which led to the accident.

4. RECOMMENDATIONS

As a result of its investigation, the Safety Board reiterated the following recommendations to the Federal Aviation Administration:

A-82-10?

Require that all multiengine, turbine-powered, fixed-wing aircraft certificated to carry six or more passengers manufactured on or after a specified date, in any type of operation not currently



required by 14 CFR 121.343, 122.350, and 135.151 to have a cockpit voice recorder and/or a flight data recorder, be prewired to accept a "general aviation" cockpit voice recorder (if also certificated for two-pilot operation) with at least one channel for voice communications transmitted from or received in the aircraft by radio, and one channel for audio signals from a cockpit area m:crophone, and a "general aviation" flight data recorder to record sufficient data parameters to determine the information in Table I as a function of time.

A-82-109

Require that "general aviation" cockpit voice recorders (on aircraft certificated for two-pilot operation) and flight data recorders be installed when they become commercially available as standard equipment in all multiengine, turbine-powered fixed-wing aircraft and rotorcraft certificated to carry six or more passengers manufactured on or after a specified date, in any type of operation not currently required by 14 CFR 121.343, 121.359, 135.151, and 127.127 to have a cockpit voice recorder and/or a flight data recorder.

A-82-110

Require that "general aviation" cockpit voice recorders be installed as soon as they are commercially available in all multiengine, turbine-powered aircraft (both airplanes and rotorcraft), which are currently in service, which are certificated to carry six or more pessengers and which are required by their certificate to have two pilots, in any type of operation not currently required by 14 CFR 121.359, 135.151, and 127.127 to have a cockpit voice recorder. The cockpit voice recorders should have at least one channel reserved for voice communications transmitted from or received in the aircraft by radio, and one channel reserved for audio signals from a cockpit area microphone.

A-82-111

Require that "general aviation" flight data recorders be installed as soon as they are commercially available in all multiengine, turbojet airplanes which are currently in service, which are certificated to carry six or more passengers in any type of operation not currently required by 14 CFR 121.343 to have a flight data recorder. Require recording of sufficient parameters to determine the following information as a function of time:

altitude

indicated airspeed magnetic heading radio transmitter keying pitch attitude roll attitude vertical acceleration longitudinal acceleration stabilizer trim position or pitch control position.



Establish at the Civil Aeromedical institute the capability to perform state-of-the-art toxicological tests on the blood, urine, and tissue of pilots involved in fatal accidents to determine the levels of both licit and illicit drugs at both therapeutic and abnormal levels.

<u>A-84-94</u>

Review the research and literature on the potential effects on pilot performance of both licit and illicit drugs, in both the repeatic and abnormal levels, and use that to develop and actively disseminate to pilots usable guidelines on potential drug interactions with piloting ability.

Also, the Safety Board made the following recommendations:

-to the Federal Aviation Administration:

Allend 14 CFR 135 to require periodic instrument proficiency checks toall Second in Command pilots required in commuter air carrier operations. (Class II, Priority Action) (A-86-98)

Issue an Air Carrier Operations Bulletin-Part 135 directing all Principal Operations Inspectors to require that Pilots in Command, as well as Second in Command pilots, be tested and be required to demonstrate proficiency in flying instrument approach procedures to the standards that are commensurate with the pilot certificate required for their respective pilot positions. (Class II, Priority Action) (A-86-99)

Issue an Air Carrier Operations Bulletin-Part 135 directing all Principal Operations Inspectors to require commuter air carrier operators to delineate in their Operations and Training Manuals missed approach procedures commensurate with Pilot in Command standards. (Class II, Priority Action) (A-88-100)

Revise Paragraph 72 of the Air Carrier Operations Inspector's Handbook Part 135 (8430.1D) to include guidance to Principal Operations Inspectors regarding the standards and level of precision to which Pilots in Command and Second in Command pilots should be tested during instrument proficiency checks. (Class II, Priority Action) (A-86-101)

issue an Air Carrier Operations Bulletin-Part 135 to verify that commuter air carrier operators use appropriate vision-restricting devices for their pilots during initial and recurrent flight instrument training. (Class II, Priority Action) (A-86-102)

Expedite the program which proposes standards for the use and evaluation of aircraft flight simulator devices to be used in training programs of 14 CFR 135 operators and, in cooperation with the Regional Airline Association, encourage and assist operators to acquire flight simulator devices. (Class II, Priority Action) (A-86-103)



Issue an Air Carrier Maintenance Bulletin-Part 135 directing all Principal Maintenance Inspectors (PMI) to be alert to significant deviations in cockpit instrumentation and equipment installations of commuter air corriers. The maintenance bulletin should provide guidance with respect to the human engineering principles which are desirable in achieving cockpit standardization and which would tend to eliminate pilot errors in the interpretation of cockpit instruments and the operation of equipment. The bulletin should direct PMIs to encourage commuter operators to provide standardization of cockpit instrumentation and equipment in their airplane fleet to the greatest extent possible. (Class II, Priority Action) (A-86-104)

Issue an Air Carrier Operations Bulletin-Part 135 directing Principal Operations Inspectors to ensure that commuter air carrier training programs specifically emphasize the differences existing in cockpit instrumentation and equipment in the fleet of their commuter operators and that these training programs cover the human engineering aspects of these differences and the human performance problems associated with these differences. (Class II, Priority Action) (A-86-105)

Amend 14 CFR 135.83 to require that all required crewmembers have access to and use their own set of pertinent instrument approach charts. (Class II, Priority Action) (A-86-196)

Issue an Air Carrier Operations Bulletin-Part 135 directing all F.incipal Operations Inspectors to caution commuter air carrier operators that have instrument flight rules authorization not to schedule on the same flight crewmembers with limited experience in their respective positions. (Class II, Priority Action) (A-86-107)

Issue an Air Carrier Operations Bulletin-Part 135 requesting Principal Operations Inspectors to put special emphasis on their check airmen program to assure that company pilots $\epsilon \simeq$ evaluated properly and that check airmen apply the training and check ride standards in a strict and standardized manner. (Class II, Priority Action) (A-86-108)

Amend 14 CFR 135.153 to require after a specified date the installation and use of ground proximity warning devices in all multiengine, turbinepowered fixed wing airplanes, certificated to carry 10 or more passengers. (Class II, Priority Action) (A-86-109)

Until the objectives and goals of the Safety Activity Functional Evaluation program are fully realized, establish and require, as an interim measure, a minimum level of direct surveillance, in terms of required tasks as well as personnel levels, to adequately oversee commuter air carrier operations. (Class II, Priority Action) (A-86-110)

Develop and issue guidelines to Air Carrier District Offices to provide for a minimum level of continued direct surveillance of commuter air carrier operators when the Principal Operations Inspector is occupied with other duties for extended periods of time. (Class II, Priority Action) (A-86-111) Conduct noise measurement surveys of all makes and models of aircraft used in 14 CFR 135 passenger-carrying operations which are now not equipped with functioning crew interphone systems. (Class II, Priority Action) (A-85-112)

Require the installation and use of crew interphone systems in the cockpits of those aircraft which are used in 14 CFR 135 pa enger-carrying operations and in which the noise levels exceed a preferred frequency speech interference level of 78 at any power setting and flight condition, and remove the crew interphone system as an item on the Master Minimum Equipment List. (Class II, Priority Action) (A-86-113)

Establish specific requirements for the placement of nighttime visibility markers at airports where preexisting markers are not available and transmissometers are not utilized with special consideration for accurately measuring the surface visibility in the vicinity of the approach end of instrument runways to assure that the published visibility minimums for an airport are met. (Class II, Priority Action) (A-86-114)

Amend the definition of radar arrival in Air Traffic Control Handbook 7110.65D to include all instrument flight rules arrivals under radar contract. (Class II, Priority Action) (A-86-115)

Amend the definition of nonradar arrival in Air Traffic Control Handbook 7110.65D to include only arrival aircraft that are not in radar contact. (Cass II, Priority Action) (A-86-116)

Amend Section C, Reder Arrivals, of Air Traffic Control Handbook 7110.65D to require that, when deviations from the localizer course by instrument flight rules arrivals are noted and the controller elects to vector the aircraft back to the localizer course, the intercept criteria of paragraph 5-121 be applied. (Class II, Priority Action) (A-86-117)

Amend Section 9, Radar Arrivals, of Air Traffic Control Handbock 7110.65D, to require that when a deviation occurs from the localizer course by an instrument flight rules arrivals and the aircraft cannot be vectored back on course within the parameters of paragraph 5-121, the pilot be informed that he appears to be too far off course for a safe approach and be asked his intentions. (Class II, Priority Action) (A-86-118)

-to the Regional Airline Association:

In cooperation with the Federal Aviation Administration, develop comprehensive industry standards for initial and recurrent pilot training programs. (Class II, Priority Action) (A-86-119)

Work with its membership to encourage the use of flight simulators or Advanced Training Devices in the pilot training programs of commuter airlines. (Class III, Longer-Term Action) (A-86-120)



Encourage its membership to provide, to the greatest extent possible, standardization of instrumentation and equipment in the cockpits of their airplane fleets. (Class II, Priority Action) (A-86-121)

Encourage its membership to institute a policy of pilot scheduling which would prevent the scheduling on the same flight of cockpit crewmembers with limited experience in their respective positions. (Class II, Priority Action) (A-86-122)

BY THE NATIONAL TRANSPORTATION SAFET'S BOARD

- /s/ JIM BURNETT Cheirman
- /s/ PATRICIA A. GOLDMAN Vice Cheirmen
- /s/ JOHN K. LAUBER Member
- /s/ JOSEPH T. NALL Member

September 30, 1986



5. APPENDIXES

APPENDIX A INVESTIGATION AND HEARING

Investigation

1.

The National Transportation Safety Board was notified about 1130 on September 23, 1985, that Henson Airli: flight 1517 had failed to arrive at its destination. A full investigation team was sent from the Washington, D.C., headquarters. Safety Board specialists were assigned to chair groups in the following areas for investigation: operations, human performance, systems, structures, powerplants, survival factors, air traffic control, maintenance records, and weather.

The following parties were designated to participate in the field phase of the investigation: the Federal Aviation Administration, Henson Airlines, Beech Aircraft Corporation, the Air Line Pilots Association, Hartzell Propellers Product Division, Airwork Corporation, Pratt and Whitney, the Virginia State Police, and the Shenandoah Valley Airport Commission.

2. Public Hearing

A 2-day public hearing was conducted in Harrisonburg, Virginia, on February 5 and 6, 1986. Parties represented at the public hearing included: the Federal Aviation Administration, Henson Airlines, the Beech Aircraft Corporation, and the Air Line Pilots Association.





APPENDIX B

PERSONNEL INFORMATION

Captain Martin E. Burns, III

Captain Martin E. Burns, III, 27, held Airline Transport Pilot Certificate No. 216768831 with an airplane multiengine land rating and with commercial privileges in single engine land airplanes. He held a Flight Instructor's Certificate with airplane single and multiengine and instrument ratings and a Basic Ground Instructor's Certificate. He held a first class medical certificate with no limitations.

First Officer Zilda A. Spadaro-Wolan

First Officer Zilda A. Spadaro-Wolan, 26, held Airline Transport Pilot Certificate No. 125560960 with airplane single and multiengine land ratings and with Commercial privileges in single engine sea airplanes. A First Class Medical Certificate was issued on August 27, 1985, with the limitation that she must wear corrective lenses when exercising her airman privileges. Waiver No. 40D48425, issued on April 17, 1985, was in effect for defective distant vision (20/200 corrected to 20/20 bilatarally).

Station Agent Mark Rapert

Hense 1 Airlines Station Agent, Mark Rapert, who was on duty at SHD before and at the time of the accident, was hired by Henson on September 1, 1981, and was certificated by the NWS to make weather observations on December 9, 1981.

Air Traffic Controller Stanley Sowers

The Gordensville Low Altitude Sector Radar Controller (R31), Stanley Sowers, who last handled the flight, was a full performance level (FPL) Air Traffic Control Specialist (ATCS) employed by the FAA for about 4 years. He had qualified for his position about 2 1/2 years before the accident and was medically qualified to hold his position.





APPENDIX C

AIRCRAFT INFORMATION

Beechcraft B99 Airliner, manufacturer's serial No. U-156, was originally purchased from Beech Aircraft Corporation on May 30, 1974, by Poeono Airlines and was assigned registration no. N339PL. Henson Airlines acquired the airplane on December 2, 1981, and changed the registration number to N339HA. The airplane was manufactured under 14 CFR 23 and was issued a Standard Airworthiness Certificate in the Normal Category on May 3, 1974. As of September 22, 1985, the airplane had accumulated a total time of 23,455.1 hours and had been subjected to 41,215 landings.

Two Pratt and Whitney Aircraft of Canada Ltd. PT6A-27 turbopropeller engines, serial Nos. PCE-40184 (left) and PCE-40029 (right,) and two Hartzell HC-B3TN-3B propellers, serial Nos. BU2537 (left) and BU4641 (right) were installed. Three Hartzell T10173B-8 blades were installed in each of the propellers. This model engine develops 680 shaft horse power (SHP) on a standard day.



APPENDIX D

-64-

ATC TRANSCRIPT



Memorandum

WASHINGTON ARTC CENTER Leesburg, Virginia 22075

Date Subject TRANSCRIPTION concerning the accident involving HNA1517, Beechcraft Airliner on September 23, 1985 Reply to From Charles R. Reavis Air Traffic Manager, Washington Center, ZDC-1

Attn of ZDC-523

Te

US Department of Vansoonation **Pederci Arietion**

Administration

ž

This transcription covers the time period from September 23, 1985, approximately 1345 GMT until approximately 1428 GMT. The times on the master voice recording tare are erratic and not always reliable. Times in parentheses are approximate, calculated by stop-watch sad computer data.

Agencies Making Transmissions	Abbreviation	
Washington Air Route Traffic Control Center, Casanova Low Radar/Handoff Conrroller	R/102	
Washington Air Route Traffic Control Center, Gordonsville Lou Radar/Handoff Controller	R/131	
Washington Air Route Traffic Control Center. Gordonsville Low Radar Controller	R31	
Henson Cne Five One Seven	HNA1517	

I HEREBY CERTIFY that the following is a true transcription of the recorded conversation pertaining to the subject aircraft accident.

DONALD R.

Quality Assurance Specialist Tirle



(1345:00)		Dcgin transcription
(1346)		
(1347)		
(1348)		
(1349)		
(1350:14)	HEA1517	Henson fifteen seventeen six thousand
(1350:15)	r/lc2	Henson fifteen seventeen at six thousand Wasnington ident altineter at Shenandowh three zero one niner
(1350:23)	HNA1517	one niner thank you
(1351)		
(1352)		
(1353)		
(1354)		
(1355)		
(1356)		
1357:35	R/L32	Henson fifteen seventeen contact Mashington Center one two four point two five good day
1355:36	HN:A1517	twenty four and a quarter: good day
(1357:42)	HNA1517	Wash Henson fifteen seventcen with you six thousand

5.



APPENDIX	D	-66-
(1357:43)	k/L31	Henson fifteen seventeen Mashington Center Shenandoah Valley weather is estimated two thousand overcast two miles fog and naze temperature six three dew point missing winds are calm altimeter three zero one niner
(1357:54)	HNA1517	one nine and we show established on victor one forty three is it possible for lower
(1357:55)	k/L31	I'll nave it for you in five miles
(1357:56)	HNA1517	Ckay
(1358)		
(1359:14)	R/L31	Henson fifteen seventeen you're cleared to the Shenandoah valley airport via victor one forty three CEROL direct cross CEROL at or above five thousand cleared for approach Shenandoah Valley airport
(1359:20)	HNA1517	Okay we'll do all of the above fifteen seventeen
(1406)		
(14.)])		
(1462)		
(1403:25)	R/L31	Hfnson fifteen seventeen radar services terminated report cancellation arrival time this frequency if unable through flight service
(1403:28)	HNA1517	Roger that we'll call you later
(1404)		
(1405)		

APPENDIX D



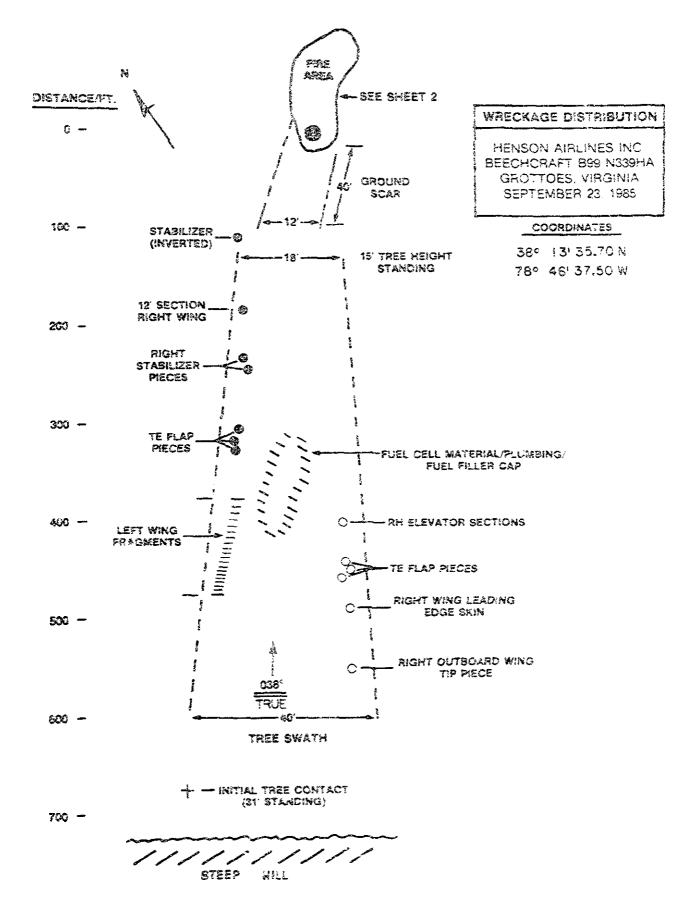
(14%5)		
(1407)		
(1408)		
(1409)		
(1410)		
(1411)		
(1412)		
(1413)		
(1414:17)	R/L31	Henson fifteen seventeen Washington
(1414:17)	HUA1517	go ahead
(1414:18)	K/L31	fifteen seventeen say your position
(1414:19)	HNA1517	ah we were gonna ask you we're showin a little west of course the inbound course here
(14]4:24)	R/L31	Okay Sir uncerstand your inbound now
(1414:25)	HNA1517	ah yes we're turnin inbound now sir
(1414:25)	R/L31	Report passing STAUT please
(1414:26)	HNA1517	Roger that
(1415:51)	HEA1517	kasn Center Henson fifteen seventeen
(1415:52)	R/L31	Was that Air Virginia fifteen fifteen

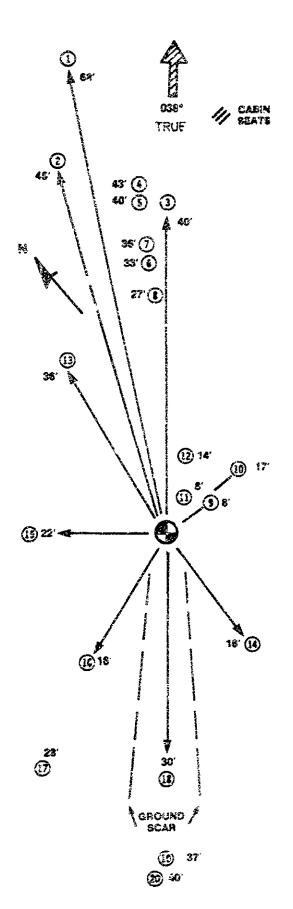
	APPENDIX	ם	-68-
		-	
· · · · .	(1415:53)	HNA1517	Henson fifteen seventeen
	(1415:54)	R31	Henson fifteen seventeen 90 ahead
	(1415:55)	NKA1517	Yes <i>si;</i> you're showin us east of the inbound course over the Valley
	(1415:59)	R3f	Henson fifteen seventeen racar contact is lost I do not see ya
	(1416:00)	HNA1517	Okay roger that thank you
	(1417:49)	R31	Henson <i>fifteen</i> seventeen ah have you been established now on the ILS if not ah suggest you execute a missed approach
	(1418:04)	R31	Henson fifteen seventeen Wachington
	(1419:02)	R31	Henson fifteen seventeen Sashington
	(1420)		
	(1421)		
	(1422:26)	R31	Henson fifteen seventeen Washington
	(1423)		
	(1424)		
	(1425)		
	(1426)		
	(1427)		
	(1428)		End transcription

いたいないないないないないないないので、そうでもうという

APPENDIX E

WRECKAGE DIAGRAMS





WRECKAGE DISTRIBUTION	and the second se
HENSON AIRLINES INC.	
BEECHCRAFT B99 N339HA	
GROTTOES. VIRGINIA	
SEPTEMBER 23, 1985	
COORDINATES:	

38° 13' 35.70 N 78° 46' 37.50 W

SHEET LEGEND

- BASE OF UPROOTED TREE 50' LENGTH
- 1.--NOSE LANDING GEAR/TIRE
- 2-NO 1 ENGINE (SN 40184)
- 3.-COCKPIT AREA
- 4.-LH WHEEL WELL/LANDING GEAR
- 5-WING SPAR STRAP (INTACT)
- 6.--INBOARD FLAP SECTION (RH)
- 7 -- RH WHEEL WELL/LANDING GEAR 8 -- WING CENTER SECTION
- 9-VERTICAL STABILIZER
- 10-TOP AFT FUSELAGE SECTION
- 11 -NO 2 ENGINE PROP
- 12.---NO. 2 ENGINE (SN 40029)
- 13-NO 1 ENGINE PROP/REDUCTION GB
- 14 -RUDDER & TRIM TAB
- 15-LH OUTBOARD FLAP SECTION
- 16 -- NOSE AVIONICS COVER
- 17 --- OUTBOARD SECTION -- LH STABILIZER
- 18 -- OUTBOARD WING TIP SECTION (LH)
- 15.—TAIL CONE STRUCTURE/FWD OF STABILIZER ATTACH POINT
- 20-RIGHT STABILIZER & ELEVATOR



APPENDIX F

WEATHER INFORMATION

The SAWRS at SHD consists of:

- A. Two aircraft type altimeters calibrated in August 1984 and September 1984. Comparison readings were taken on September 23, 1985, and the notation on the Surface Weather Observations form (MF1-10C) indicated that both read 30.17 inHg.
- B. Windspeed and wind **direction** readouts.
- C. Instrument shelter with thermometers.
- D. Ceiling light and a clinometer.
- E Weather **balloons**.
- **F.** Visiiity reference charts.
- G. Wind sensor located on top of the main terminal building.

The SHD SAWRS was inspected by the NWS on March 22, 1985, and by the FAA on September 21, 1984. The NWS rated the station as "excellent." The report noted that the equipment was in good working order and that the station was well maneged.

An automatic weather observing system (AWOS), manufactured by ARTAIS, Inc. of Columbus, **Chio**, is located in the FBO building at SHD. The following perameters are generated by the system: time, temperature, wind direction, wind speed, and altimeter settii. Transmission of the information is accomplished by a computerized voice which can be accessed either by telephone or the locator (NDB) at the outer marker (LOM.) The system requires both annual and quarterly maintenance. The last quarterly maintenance was performed in November 1984.





APPENDIX G

AERODROME INFORMATION

SHD is located at $38^{\circ}15'8"$ north latitude and $78^{\circ}53'8"$ west longitude. Field elevation is 1,201 feet m.s.l. There is one runway designated as 4 and 22, with a magnetic orientation of 045° and 225°. It is 6,002 feet long by 150 feet wide, is constructed of asphalt, and is grooved. It is equipped with a high intensity runway lighting system (HIRL). Runway 4 has a medium intensity approach lighting system with runway alignment indicator lights (MALSR) and a four-box Visual Approach Slope Indicator (VASI) on the left side of the runway with a 3.0° approach angle and a threshold crossing height of 60 feet. There is a pole obstructing the approach. The control zone is effective from 1100 to 0400 Z daily (1 hour earlier during daylight saving time).

The airport currently maintains an Ansul 480 Dual-Agent Firefighting/Securing Vehicle, which is mounted on a 4-wheel driver chassis and contains 1,350 pounds of Purple K dry chemical and 200 gallons of FC 14 "lightwater." It is equipped with proximity suits, hand-held fire extinguishers, treathing packs, and rescue tools.

The airport is owned and operated by the Shenandoah Valley Airport Commission, which also operates the FBO.

(The above information is excerpted from the United States Government Flight Information Publication, Airport/Facility Directory, Northeest U.S., and it is subject to change.)



§ 41.65

class rating, who seeks an airship class rating, must meet the requirements of paragraph (b) of this section as though seeking a lighter-than-air category rating.

(d) Type rating. An applicant for a type rating to be added on his pilot certificate must meet the following requirements:

(1) He must hold, or concurrently obtain, an instrument rating appropriate to the aircraft for which a type rating is sought.

(2) He must pass a flight test showing competence in pilot operations appropriate to the pilot certificate he holds and to the type rating sought.

(3) He must pass a flight test showing competence in pilot operations under instrument flight rules in an aircraft of the type for which the type rating is sought or, in the case of a single pilot station airplane, meet the requirements of paragraph (d)(3) (l) or (ii) of this section, whichever is applicable.

(1) The applicant must have met the requirements of this paragraph in a multiengine airplane for which the type rating is required.

(ii) If he does not meet the requirements of paragraph (d)(2)(i) of this section and he seeks a type rating for a single-engine airplane, he must meet the requirements of this subparagraph in either a single or multiengine airplane, and have the recent instrument experiences set forthe in \$ 01.07(c), when he applies for the flight test under paragraph (d)(2) of this section.

(4) An applicant who does not meet the requirements of paragraphs (2) (1) and (3) of this section may obtain a type rating limited to "VFR only." Upon meeting these instrument requirements or the requirements of \S 61.73(e)(2), the "VFR only" limitation may be removed for the particular type of alreraft in which competence is shown.

(5) When an instrument rating is issued to the holder of one or more type ratings, the type ratings on the amended certificate bear the limitation described in paragraph (d|A|) of this section for each airplane type rating for which he has not shown his instrument competency under this paragraph.

14 CFR Ch. 1 (1-1-86 Edition)

§ 61.45 Instrument rating requirements.

(a) General. To be eligible for an instrument rating (airplane) or an instrument rating (helicopter), an applicant must-

(1) Hold at least a current private pilot certificate with an aircraft rating appropriate to the instrument rating sought;

(2) Be able to read, speak, and understand the English language; and

(3) Comply with the applicable requirements of this section.

(b) Ground instruction. An applicant for the written test for an instrument rating must have received ground instruction, or have logged home (tudy in at least the following areas of aeronautical knowledge appropriate to the rating sought.

cl) The regulations of this chapter that apply to flight under IFR conditions, the Airman's Information Manual, and the IFR air traffic system and procedures;

(2) Dead reckoning appropriate to IFR navigation, IFR navigation by radio alds using the VOR, ADF, and ILS systems, and the use of IFR charts and instrument approach plates;

(3) The procurement and use of aviation weather reports and forecasts, and the elements of forecasting weather trends on the basis of that information and personal observation of weather conditions; and

(4) The safe and efficient operation of airplanes or helicopters, as appropriate, under instrument weather conditions.

(c) Flight instruction and skill-airplance. An applicant for the flight test for an instrument rating (airplane) must present a logbook record certified by an authorized flight instructor showing that he has received instrument flight instruction in an airplane in the following pilot operations, and has been found competent in each of them:

(1) Control and accurate maneuvering of an airplane solely by reference to instruments.

(2) IFR navigation by the use of the VOR and ADF systems, including compliance with air traffic contrastructions and procedures.

(3) Instrument approaches to pub. Ished minimums using the VOR, ADF, and ILS systems (instruction in the use of the ADF and ILS may hereceived in an instrument ground to here and instruction in the use of the ILS glide slope may be received in an airborne ILS simulator).

(4) Cross-country flying in simulated or actual IFR conditions, on Federal airways or as routed by ATC, including one such trip of at least 250 nautical miles, including VOR, ADP. and ILS approaches at different airports.

(5) Simulated emergencies, including the recovery from unusual attitudes, equipment or instrument multunetions, loss of communications, and engine-out emergencies if a multiengine sirplane S used. Md missed approach procedure.

(d) Instrument instruction and skill-(helicopter). An applicant for the flight test for an instrument rating (helicopter) must present a logbook record certified to by an authorized flight instructor showing that he has received instrument flight instruction in a helicopter in the following pilot operations, and has been found competent in each of them:

(1) The wntrol and accurate maneuvering 01 a helicopter solely by reference to instruments.

(2) IFR navigation by the use of the VOR and ADF systems, including mm pliance with air traffic instructions and procedures.

(3) Instrument approaches to published minimums using the VOR, ADF, and ILS systems (instruction in the use of the ADF and ILS may be received in an instrument ground trainer, and instruction in the use of the ILS glide slope may be received in an airborne ILS simulator).

(4) Cross-country flying under simulated or actual IFR conditions, on Federal airways or as routed by ATC, including one flight of at least 100 nautical miles, including VOR, ADP, and ILS approaches at different airports.

(5) Simulated IPR emergencies, including equipment malfunctions, missed approach procedures, and devistions to unplanned alternates.

(e) Flight experience. An applicant for an instrument rating must have at

least the following flight time as a pllot:

(1) A total of 125 hours of pilot flight time, of which 50 hours are as pilot in command in cross-country flight in a powered aircraft with other than a student pilot certificate. Each cross-country flight must have a landing at a point more than 50 neutical miles from the original departure point.

(2) 40 hours of simulated or actual instrument time, of which not more than 20 hours may be instrument instruction by an authorized instructor in an instrument ground trainer acceptable to the Administrator.

(3) 15 hours of instrument flight instruction by an authorized flight instructor, including at least 5 hours in an airplane or a helicopter, as appropriate.

(f) Written test. An applicant for an instrument sting must pass a written test appropriate to the instrument rating sought on the subjects in which ground instruction is required by paragraph (b) of this section.

(g) Practical test. An applicant for an instrument rating must pass a flight test in an simplane or a helicopter, as appropriate. The test must include instrument flight procedures aslected by the inspector or examiner conducting the test to determine the applicant's ability to perform competently the UFR operations on which instruction is required by paragraph (c) or (d) of this section.

(Doc. No. 11803, Aradi. 61-60, 33 FR 3161, Feb. 1, 1973, as amended by Aindt. 61-70, 47 FR 3486, Jan. 28, 1982; Aradi. 61-75, 50 FR 19224, May 7, 1985)

§ 51.57 Category II pile4 authorization reguirementa.

(a) General An applicant for a Category II pilot authorization must hold-

(1) A pilot certificate with an instrument rating or an alrine transport pilot certificate; and

(2) A type rating for the airplane type if the authorization is requested for a large airplane or a small turbojet airplane.

(b) Experience requirements. Except for the holder of an airline transport ы С. С. APPENDIX

Шí

'র্ব' দুশ

man when the here contraction, and alterate ear-

LCACE. mouths phy with withe user aleado an buy this mountain to redukees (2) Fight at musuly alow airpreda.

261 19 8

smoods nosolada bollioras bas prosches. Bays, power as epproprists, era iniditar, ushir provision so-(3) NOTION AND COOSOWING LONGING

sud tendings, climbs, and dracente; allogial construction mumikals (*)

BIDELESUCA ODELETIONAL MUN propeller(s), including normal and RGBIJ aldallo uno dua 13893 subnet eldeverter a rite beighter possignta as to notherago (6)

nəşti al gradula suignelliam a it asunbecord suc-nitign fine another productions. noisilies , idgit of suit anotraullase control with power loss or equipment. (6) Encryency procedures, each as

Supply and the desilar bas relicion and andbulari (b) Meleoplers, (1) Prefilight duties,

COLDS' FUG GERCEURS: (2) Bualant and level flight, challes,

SOULIDIAL DUNOLT AG BULLAA (3) VIL (VARDE, DOVERING, 200 MISORY,

1980)DUS1 DUN ettosnet buiwe-oris bra factor (F)

-togo metter philses has frogree (8) **MAJAROO** -or bus rowed this prover and ro-

:ธนอก breegations and radio communessomebions molellos galbulon evolution

(1) (10008-conuta tubut whenstons:

terroitarsicoob biqar bua terruitat rowood failung, emesses fanoliatored on contined areas and planacica, auenolisismo isentonel no-llor bus ello isnding on slopes, high slittude take. (8) Emerancy operations, including DUN

guidivide servicing. bua nollosquil anti antibuloni evolta (c) Gurapiants (1) Freilight oper-

sunsoesb bna ,sdraig and the sud level fight, carna,

RECTORECCE punols of enlowed that (5)

SEDUCATION NOTE recovery from high rates of descent at brue to nothingoost shit brue , sbesserin wole reactions as entrovered (b)

santbase bas (5) Normal and crosseled takeoffs

> Jollq ginaus tab restance a to avoltation bus regularity allows, VPR and UPH, Including the

> COD, and 1974 approaches. real with the VPR and IPR neverse. to sur sai bus ,galnodow beeb ,egala (3) Aliship navigation, including pl-

> concentration of the second second -21 2011 10 GUODANIAN DRA 200 2011. (5)

> ,suald fiberord a brasta plates. FFI to ash add bus anotherado FFI (4) ATC procedures for VER and

> evention weather reports and tortee -0148 Io sen bits insurancond onl bits aluori bita secon via to collettore. (2) Meteorology, including we char-

> has provide a procedures. -a! highl bus bauong quanta (8) TRINES

> regnound brocegner enersency operations, including Iree ona composion pullariono utrana (F)

> indiations, and flight operations: cial free balloon plloting privileges, of this chapter perturent to consider-(e) Fire bulloona (1) The resolutions

TISOHABIYANII HOOL dad eyri rol magnence oldsngam orb baa sitatio leolulanorsa lo san off (8)

ince ballooning; reports and forecasts appropriate to Tendasw Leonuanoisa to san bria Just. mant operations, and the procuremodian son on insolutions sholld -noo recognition of weather con-

bus period notablish (4) Free balloon flight and ground

proximity to buildings and power water landings, and operations in ontrol and protection, high wind and emergency procedures such as crowd runce for free balloons, including -999035 pus saldiound summand() (3)

. VINNESSON HART TRUNK

perently as a commercial pilot. perform each of these operations comos pasagard insoliqua and bruch and on and surveyon consumed and much used filthe instructor who has given contain an endoresment by an authortaum goodgoi aid , golfibba of .anolta -rodo solly entrychlot ont least in al tol control tright barrodius as nort not cortificate must have losged instruc-The applicant for a commercial pilot.

-aminy solution base deciration of a second (a) Atrolance. (1) Prefilsht duties, in-

> JUBROS & BULLET & ASIAW TOL through to propaga out of theirport

> Trueportation Estely Board' lenotien sill to sinsaistupsi soi incretal pilot, and the accident reportprivileges, and limitations of a comthis chapter governing the operations, to enclainest off (1) leaved (a)

> pira (souropi cities of fillent which explisit to estops which will be a solution of the prime and the prime and the prime and the second secon

*#pos08 some of surface performance somewhere and the significance sympled bus guiles in balling and balance modive one with anti-read south da data, controlladie provellora, high althe use of flags, retrectable landing antioniani analurisco susiquia (b)

anteristics of all masses and froma, (X) prefeorology, including the charbreed vishes notwrodener?' Lenotav and to sinsmorting requirements of the out bus , joild theretore inter- and the a to enoissimal bus , saysilving , enois this chapter which apply to the operto molifiuper sill (1) Auryroton (d)

cal weather reports and foreeasts: dinanoras to sau ana massornoorg ant bus Bullasoorel ladiasw to amonthis

tradio adda for VPH navigation; and and dead reckoning, and the use of and the magnetic compass for pilotage shinds institutions to say soft (E)

urbues source of the sought. of helicopters or gyrophenes, as appronoliarselo insicilis bas size self (P)

requirements of the Mational Traus-Relievens, and the accident reporting glider plict operations, privileges, and this chapter pertinent to commercial to enomenance (1) The regulations of

manetic compass, and radio otientaorse of seroneutical cherts and the (3) Olider navigation, including the portation Safety Board;

2001

production and use of acconduced and bue the ground and in filght, and the tions at concern to the glider pilot. A The recognition of weather situa-

biene benonnance apeads and salery tow procedures, signals, critical sailor suders, including ground and acto nolizated installie bas else en'r (b) bus (staroots and forecasts; and

to enolvaiuges of T (1) adsherts (b)

breconnous

this chapter perchant to analy oper-

-ni bruwry ileinw ni steeldus eith ne Juguon Soules Matsuk sols to estartagong -qa nolle dinako nollinw a basel (b) 2.2

pus (181.184 by \$ 61.127; and -mars doling no scont most remnance the leans rejected by the menector or propriate to the rating he seeks, cover-(e) it was an oral and flight test ap-

AU 253 51 Europer and or siddle notice tradens mus (f) County with the provisions of

10101 ST VON , COSIO NT (1)00: 350 [1603] Varat: 01-60, 22 PH 5161.

webstwood testernovoa - 231.100

areas of scronautical knowledge spborne ectedy, in at least the following to uphered a course of hustinedion or winter the best set and pure sumore somebre invel present evidence -ni bearsoultue ne most nutreartent certificate must have lossed ground tolly laborated a rol manufactal pilot

and to not construct or hire. ther is called funders and the property

171 198

eally more and here and

AMADDANALY ISLING

1884L184 bus selections soon north enotion AND LETINGS MARKED IN AND LINE HIMallions under which those certificates pilot certificate, and muma, the conlabored for the bounder of commercial -equippor equipmentations stud.

unsvers) winspressinger thildigity - ESTIPS

-Janin moried a jetachilitico foliq faistennies a rol sidialis od off

an nanw bayonar as of that he rolling ATBREEDORI OTB ES OTBOLHITED TOP I KILL DO DOORIG FUOLINIAMI PULINANIO VARIA AND to eventual the bushest fanguage, or (b) the support of the state and and (a) It's at least 14 years of age;

enove thet he can need, meak, and un-

s kilder of a free belloon, sa appropritoliq of eldanu mill assem Jari's vonsis that he has no known medical defiander or iree balloon ralling, certify of this chepter, it, in the case of a tred return banes stanfilter testern exelo-broose bling a tenel to blots (c) Corners in the sector of the s

-isting i veduked by i difference

(24466-143 46-1-1)(北3 46-1-91



14 Cra Ch. 1 (1-1-86 Edition)

(5) Airport and traffle pattern operations, including collaton aveldance precautions and reallo permunications:

(7) Cross country flight operations; and

(8) Emergency procedures, such as power fatures, realignent mailunctions, maximum performance takeoffs and landings and she lated liftoffs at low alspeed and high angles of attack.

(d) Gliders. (1) Preflight duties, licluding glider assembly and preflight inspection;

(1) Glider launches by ground (auto er which) or by zero tows (the applicant's certificate is limited to the kind of tow selected);

(3) Precision maneuvering, tacluding straight glides, turns to headings, steep turns, and spinit in both directions;

(4) The correct use of saliplane performatice speeds, flight at critically slow alrepeeds, and the recognition of and recovery from stalls entered from straight flight and from turns; and

(5) Accuracy approaches and landings, with the nove of the glider coming to rest short of and within 100 feet of a line or mark.

(2) Arships. (1) Ground handling, mooring, and preflight operations;

(2) Straight and level flight, turns, climbs, and descents, under VFH and simulated IFR conditions;

(3) Takeoffs and landings with posttive and with negative static lift;

(4) Furns and figure eights:

(5) Precision turns to headings under simulated IFR conditions;

(6) Preparing and filing IFR flight plana, and complying with IFR clearances;

(7) IFR radio navigation and instrument approach procedures;

(3) Cross country flight operations, using pilotege, dead reckoning, and redio aids, and

(9) Emergency operations, including engine-out operations, free ballooning to airchip, and ripcord procedures (may be simulated).

(f) Free balloons. (1) inflating, rigking, and mooting a free balloon;

(2) Ground and flight cres briefing,

- (3) Ascents;
- (4) Descents;
- (6) Landings;

(6) Operation of cirborne heater, if
 balloon is so equipped, and
 (7) Emergency operations, including

the use of the sipcoid imay be almulated), and revovery from a terrainel velocity descent if a balloon with an airborne hester is used.

\$ 61.129 Airplane wing: Acconability expertence

(a) General. An applicant for a commercial pilot certificate with an airolone rating must hold a private pliot certificate with an a plane peting. If he does not hold that certificate and rating he must meet the flight exterience requirements for a private pilot certificate and airplane rating and pass the applicable written and practical test prescribed in Subpart D of thir part. In addition, the applicant must hold an instrument rating (airplane). or the commercial pilot certificate that is issued is endorsed with a limitation prohibiting the carriage of pasrenser, for hire in airdanes on crosscountry flights c* more than 50 neutical miles, or at night.

(b) Flight time of pilot. An applicant for a commercial pilot certificate with an nirphone rating must have a total of at least 250 hours of flight time as pilot, which may include not more than 50 hours of instruction from an authorized instructor in a ground trainer acceptable to the Administrator. The total flight time as pilot must include--

(1) 100 hours in powered aircraft, including at least-

(i) 50 hours in sleplanca, and

(ii) 10 hours of flight instruction and practice given by an Authorived flight instructor in an airplane having a retractable landing gear, flaps, and a controllable pitch propeller; and

(2) 50 hours of flight instruction given by an authorized flight instructor, including—

(i) 10 hours of instrument instruction, of which at least 6 hours must be in flight in airplanes, and

(ii) 10 hours of instruction in preparation for the commercial pilot flight test; and

(3) 100 hours of pilot in command time, including at least:
(i) 50 hours in airplanes.

Nervi Aviston Adolatisation, DDT

(ii) be nows of cross country flights, each flight with a notifing of a point more than 65 nautical index from the original departure point. One flight must have landings at a minimum of three points, one of which is at least 150 neutical index from the original departure point if the flight is conducted in flawail, or at least 250 nautital miles from the original departure point if it is conducted classwhere

(iii) 5 hours of night flying including at least 10 takeoffs and landings as sole manipulator of the controls.

(Seec. \$13(a), 661, 832 and 897, Pederal Aviation Act of 1958, as appreciat (40 U.S.C. 1354(a), 1421, 1432, and 1447, and rec. 6(c), Department of Transportation Act (48 U.S.C. 1855(c))

(100c. No. 11202, Analt. 61-60, 53 FR \$161, Feb. 1, 1973, as anti-stod by Amox. 61-73, 47 FR 46063, Oct. 14, 1932)

61.131 Notweerst callege Assessation cuprises.

(a) *H. licopter.* An applicant for a conunercial plicit certificate with a helicopter rating must have a total of at least 150 hours of flight dise as plicit, including...

(1) 100 hours in percent sire, all and at least 50 hours in helicopters;

(2) 100 hours of pilot in conducted time, including a cross-country flight with landings at three points, each of which is more than 50 nautical ralles from each of the other points;

(3) 40 hours of flight instruction from an authorized flight instructor, including 15 hours in helicopters; and (4) 10 hours as pliot in covaniand in

(i) Five takeofis and ian. how et

night; and

(ii) Takeoffs and landings at three different simplets which serve both simplenes and belicopters; and

(iii) Takeoffs and landings at three points other than alread s.

(b) Gyroplancs. An epolleant for a commercial pilot certificate with a gyroplate rating neust have a lotal of at least 200 hours of flight time as pilot, including...

100 hours in powered sirciafi;

(2) 100 hours as pilot in command, including a cross-country flight with landings at three points, each of which

5 6 7. 127

is name than its natural value from - rach of the stars two points:

(3) 78 home as pilot in counters' in pyroplanes, buchday-

(i) Filghts with tabeatle and hastings at three different payed sirports and three unpayed sirports; and

(1) Three flights with takeoffs and landings at an airport with an operaing control tower, and

(4) Twenty hours of flight hadrastion in graduates, including 5 hours in preparation for the commercial pliot flight test.

CLIES Give raising Assumables caparisers

An applicant for a commercial pilot certificate with a glider rating musmest either of the following accountical experience requirements:

(2) A total of at least 25 hours of pilot time in alternatic including 20 bours in gliders, and a total of 160 glider flights as pilot is command, including 25 flights during which 500° turns were made: or

(is) A total of 200 hears of pilot time in neavier-then-air sincraft, including, 20 cilder flights as pilot in command during which 360° turns were made.

\$61.125 Alrohip tailog: Arcomouthed approximate.

An opplicast for a commercial photo ocriticate with an airship vathy subst have a total + I at least 200 hours of flight time as pilot, including---

(a) Fifty hours of flight time as pliot in strahips;

(b) 50 hence of flight that performing the duties of pilot in conneard in archive, including--

(1) 10 hours of creas-country flight; and

(2) 10 hours of night flight; and

(c) 60 hours of instrument time, of which at least 20 hours must be in flight with 10 hours of that flight time in alcohips.

5 61.181 Free balloon sating: Associations experience.

An applies of for a commercial pliot certificate with a free balloon rating must have the following flight time as pliet: j.

- 3

(_))



\$ 61.155

App

ENDIX

tr

4

Ø

Podarul Avlation Administration, DOT

š 41.139

(a) If a gas belicon or a hot air balicon with an airborne heater is used, a total of at least 35 hours of flight time as pilot including--

 20 hours in free balloons; and
 10 flights in free balloons, including-

(i) Six flights under the supervision of a commercial iree balloon pilot; (ii) Two with flights;

(ii) Two solo flights:

(iii) Two flights of at least 2 hours duration if a gas balloon is used, or at least 1 hour duration if a hot air balloon with an airborne heater is used; and

('v) One secont under control to more than 10,000 feet above the takeoff point if a gas balloon is used or 5,000 feet above the take off point if a hot air balloon with an airborne heater is used.

(b) If a hot air balloon without an airborne heater is used, 10 flights in free balloons including—

(i) Six flights under the supervision of a commercial free balloon pilot; and (2) Two solo flights.

\$61.159 Commercial pilot privileges and limitations: General.

The holder of a commercial pilot certificate may:

 (a) Act as pliot in command of an aircraft carrying persons or property for compensation or hire;

(b) Act as pilot in command of an aircraft for compensation or hire; and

(c) Give flight instruction in an s'rship if he holds a lighter-than-air category and an airship class rating, or in a free balloon if he holds a free balicon class rating.

961.161 Airship and free balloon reducer Limitations

(a) If the applicant for a free balloon class rating takes his flight test in a hot air balloon without an alreorne heater, his pilot certificate contains an endorsement restricting the exercise of the privileges of that rating to hot air balloons without airborne heaters. The restriction may be deleted when the holder of the certificate obtains the pilot experience and passes the test required for a rating on a free balloon with an airborne heater or a gas balloon.

(b) If the applicant for a free balloon class rating takes his flight test in a hot air balloon with an alroome heater, his pilot certificate contains an endorsement restricting the exercise of the privileges of that rating to hot air balloons with airbonse heaters. The restriction may be deleted when the holder of the certificate obtains the pilot experience required for a rating on a gas balloon.

14 CPR Ch. 1 (1-1-66 Edition)

Subpart P-Airline Transport Plists

Avrmourry: Scor. 315(a), 314, 601, and 807; 49 U.S.C. 1354(a), 1355, 1431, and 1437, unless otherwise noted.

\$41.151 Bigibility requirements: General.

To be eligible for an airline transport pilot certificate, a person must-

(a) Be at least 23 years of age:

(b) Be of good morsi character;

(c) Be able to read, write, and understand the English language and speak it without accent or impediment of speech that would interfere with twoway radio conversation;

(d) Be a high school graduate, or its equivalent in the Administrator's opinion, based on the applicant's general experience and aeronautical experience, knowledge, and skill;

(e) Have a first-class medical certificate issued under Part 67 of this chapter within the 6 months before the date he applies; and

(f) Comply with the sections of this part that apply to the rating he seeks

(Doc. No. 1179, 27 PR 1966, Aug. 10, 1961, Redesignated by Doc. No. 11903, Andt. 61-60, 35 PR 3161, Peo. 1, 1973)

\$ \$1.163 Airplane rating: Acreasutical knowledge.

An applicant for an airline transport pilot certificate with an airplane rating must, after meeting the requirements of §§ 61.151 (except paragraph (a) thereof) and 61.155, pass a written text on-

(a) The sections of this part relating to airline transport pilots and Part 131, Subpart C of Part 65, and [§ 91.1 through 91.9 and Subpart B of Part 91 of this chapter, and so much of Parts 51 and 25 of this chapter as relate to the operations of air carrier aircraft; (b) The fundamentals of air navigation and us > of formulas, instruments, and other navigational aids, both in aircraft and on the ground, that are uncersary for navigating aircraft by instruments;

(c) The general assign of weather pollection and dissemanation;

(d) Weather maps, weather forecasting, and weather sequence abbreviations symbols, and nomenclature;

(e) Elementary meteorology, including knowledge of cyclones as associated with fronts;

(f) Cloud format

(g) National Weather Service Federa', Meteorological Handbook No. 1, az amended;

(h) Weather conditions, including ising conditions and upper-sir winds, that affect acronautics' scivilies;

(i) Air navigation facilities used on Pederal airways, including rotating 'scons, course lights, radio ranges, and radio marker beacons;

(j) Information from airplane weather observations and meteorological data reported from observations made by pilots on air carrier flights;

(k) The influence of issrain on meteorological conditions and developments, and their relation to air carrier flight operations;

(i) Radio communication procedure in aircraft operations; and

(m) Basic principles of leading and weight distribution and their effect on flight characteristics.

[Doc. No. 1179, 37 FR 7868, Aug. 10, 1862, as smended by Andt. 61-11, 25 FR 14918, Nov. 4, 1964: Andt. 61-26, 32 FR 1578, Apr. 11, 1967; Andt. 61-46, 36 FR 12011, July 28, 19771. Redesignated by Doc. No. 11803, Andt. 61-60, 38 FR 3161, Feb. 1, 1973, as assended by Ansth. 61-64, 43 FR 51592, Nov. 22, 18761

961.185 Airplane rating: Aeronautical exseriesce.

(a) An application for an airling transport pilot certificate with an airplane rating must hold a commercial pilot certificate or a foreign airling transport pilot or commercial pilot license without limitations, issued by a member siste of ICAO, or he must be e pilot in an Armed Force of the United Biates whose military experience qualifies him for a commercial pilot certificate under § 61.73.

(b) An applicant must have had-(1) At least 250 nours of flight time as pliot in command of an airplane, of as copilot of an airplane performing the duties and functions of a pilot in command under the supervision of a pilot in command, or any combination thereof, at least 100 hours of which were cross-country time and 25 hours of which were night flight time; and

(2) At least 1,500 hours of flight time as a pliot, including at least-

(i) 500 hours of cross-country flight time;

(ii) 100 hours of night flight time; and

(iii) 75 hours of sctual or ainfulsted instrument time, at least 50 hours of which were in actual flight.

Flight time used to meet the requirements of paragraph (b)(1) of this section may also be used to meet the requirements of paragraph (b)(2) of this section. Also, an applicant who has made at least 20 night takeoffs and landings to a full stop may substitute one additional night takeoff and landing to a full stop for each hour of night flight time required by paragraph (b)(2)(1) of this section. However, not more than 25 hours of night flight time may be credited in this panner.

(c) if an applicant with less than 15% hours of pilot-in-command time otherwise maste the requirements of paragraph (b)(1) of this section, his certificate will be endorsed "Nolder does not meet the pilot-in-command flight experience requirement of ICAO", as prescribed by atticle 39 of the "Convention on International Civil Aviation." Whenever he presents satisfactory written evidence that he has accumulated the 150 hours of pilot-incommand time, he is entitled to a new certificate without the endorsement.

(d) A commercial pilot may credit the following flight time toward the 1,500 hours total flight time requirement of paragraph (b)(3) of this acction:

(1) All second-in-command time Lpquired in airplanes required to have more than one pilot by their approved Aircraft Flight Manuals or airworthiness certificates; and



【時]時至 漢字 四昧時 "名句等王者 封字 王王 声吟 王召 法驱动权者 24 11-01-14-1 an 18191 '1 444 '1441 265 68 68 62

bestizenersk yriter Parameri 181.150

folly frist-manus a blast band sollar Slavo indor a filler strothigger foller fread where will the the fol meating the (2) `` \$41}14849%\$\$

to ensol eccl least to bart same feared innollege us done realitibe of (d) when by the standard will be brain results as to device or to alcounter

- tanal in grabula -ni school of rad off off office they 6 ord) rutestor bolles a car outst sright

(9) and 1941 stoled available) are writed a standard of anosi a (1)

3.33 Hall cutanove yn to snod 666 (*)

bita product of amound drades में इन्छीमिलमा नेप्रिम के नगमान मेरी (8)

pillet in consumption of any comparation a to notelyregue out tabin huanness al folid a to enotraint baca estimb with animication business at bucoss as to branness of folic as amos of least in 2015104 Haveoust of manuel 662 (p)

un to branknot in folig a lo rais langue sits retrained in toliq e to profismil bus bits by and this and the itsel or sa second in coromana perman in rolld as arstquallen in wood de incel to drive train al berrigonoo orew enced ed tased is doldw to unot dona insummered beauturits to lautos tobrin out monutaint to emost of ies of 38 Sugar Same STAV 03 bestenti ten sultar east released a helicaster cleas MARCH & HIM MANIMITS JOIN 3204 summ on this are for an planter and and where will be (d) have (a) and assured to mamphyses and or noimplas at (0) 30222.45

13560 No 1170, 37 P32 7647, AUS 10, 1649, 64 torrelation thereof.

[ET41, 1, d94, 1819, 544, 68, 08-18, 30mA 11 1939 Redealsmarted by Date No. 11803. and the state of Aride at st. St. St. Store and and

11138 Landigators a seriegt nextone bas 189

rotor feliq vitrofsalatas of vittios and worfs faum RAV of bellasit antist sail, as a rotarcraft caregary and hellogues suitsi sasio suniqorta a hua tropistos Post ollot certificate with a rotories of areast satisfies an sol successing a my (or

37

VIII Natherlakelander, werrederit bereginst

said fulf? of freezent takes supplyings

-Head to amonemment a addited off the ins of multipasts to brateril . mus the rest relations is by the relation of the 122020

and some requirements of a place. -interaction and meeter the country with in for fit & tibre byvorage at (1) andalumba art) it cher eine in k kin

spate with to the past past to H altraugh bira ()) buta (a) \$22.151 | 10 alusars una or guarden and about the marging hoverclead the to state an interest at 12; dis II of Part 121, and

(10,01 44.91 "37FFA 68 '864' 43 STOF 446' 408 '868 WANTS

fossi , et sout , taits and ... , en du dumA WINI OF WE WERE DIREST WAS IN THIS WAY EN DEDRINGER RR (8781 ,1 HWY , IMIE 374 BE, UD -10 mark that we not by house state 14, 1857; Amit 81-46, 36 Fil 86, 397 5 1970. AND FRED FOR EX . 18. 20 MAR 44 ESPACION (Autol at \$7, 33 791 567, 368, 3140 14, 1997, 69

Confissionarial residual flatfornicial 225,138

350 MAR. 648 X

5

ter class called indiced to VER only -quotion a bear grospico therocolor a to category and a synchronic class reture. flarviole in differ elselffores for q riser eners entitle as rot tangings an (s)

ister to air certicr reforcealt oper-쀻 on the much of the charter as (1) - the Jaco Hodding a cased from

avoiration ponterorise bas subsets (2) Recorded decisio, solutionale (5) (guoj)*

no roots alous has not and their states than arthurd to estatouted used (5)

Directored of unitality brainstand End and she traffic control arecent the (*) policitation of the contraction of the contraction

such in potentially incourages a chercent -10101 FURDELING ADI HAURPHORDA ()

or sidenlings as proof thank (b) bus smollhum insigelo

(d) addargarad rebru bestel anoli off no less nothing a cese faun Sty of bailail ton aniter casts raigoulled one viorate with a mountain state appointings of paragraph (a) of this ecclor, an an anaran upor odi to rottinne ni (d) 🖡 1101210104

-10 Junia (20211 Jon Jood 4) Fundanders (Windt, 61-24, 51 P.H. 15401, Bept. 17, 1966. (hrough (m) of 1 81.153.

(notified duiled) 1.483 Aqua 43

konnable and gute operation in the storado and gute operation. In the service of the sill to collarse of the bits sldarlos were where measury in the reseminer may models end required ma-1 zy bylangland an indongant AA4 and ined sidt to a schendigh in attact 153 ₹ kenalt set: actuations sails seat landbard

(0) Mychever an opplease for an somethis memory woo yna ni sensmenter nan himser

the rational ton bue says ansighte with of stairgorogs al hard (9)88,194 ed berluper revealer interities in as more a stee the flam of the range . F. a. unition to f and with the form, and to freq tate of the otthe state of the BRIDEN INSUMBLE IN OVER VDSDIE 36 soob standilies tolly froquest solfies

. specific weiver authoutly is con-Asing any of the maneuvers for which moltoreally and in the marter sugar to wally succeed a language of a statistic class of test for an aithing transport pilot cerperformed, the person siving a flight ed of sternenam its to fixing with er rais internals and erainy (3) Just with to A sibring

They a value of a sample very set (1) allor being curcked-a it first with to A sibnorgh it benint

berd scaleria sal tor mersory saturations bevoruus a'rebion etaintree anit montha, has successfully completed (2) Within the preceding 6 calendar bus replay analyzes isi

dusreated at bettlesets serent or?)' (b) DONIONA

or a struggly of balloods over an the strptane simulator or other train. al bourdered of this million with to (a)

belefunos (Huissexxus sai insolicio and a solver (*) in Appendix A, the boboosin raish of the transmission of all (2) biss residants sind to rop.121 & to consid treating device meets the regulatrailan yo rasalemia analoria sifa (1) -11 mail templited and for the state

the sult of bearingther so with suit or A submode to tast of Appendix A to anall situper wan reduite Iterua Rowever the PAA inspector of desis-

Totabito aldt to (hiers, 1 ' § al dirot for antaliant sits

a involtage set only when the applicant's al norses that continuous of it manual



ting reput broade nurseon while, folid broughds no in own ornes oil) is same hearing, while participating at Harris by their approval about the the straint a stant of bortuper sourchaste rel borlinese sould resolvers theirs (c)

printer enginess man that the sequence, to subort 5 thous for most 1 meth stem uniters person (dx2) of this section Rovis for them institude sur trevent 131 of this change is

designing to momentuper ends scient lates grown cost and braves nots the wider parameraph (d) of this sectrough to remnant of them enders estiden only presides as it (9) BOU DRATE THEIR & LOCAL OF \$100 HOURS

-buttut folia a en anti fikiti in muni oue, i sense the event for server (1) -- notices with to (kus)

Jun junis rosmans Justifi ald In show bus said baumniozai buores But to insorte of mant prove on and

-224 wirds to (Sud) fights that it within (2) Otherwise meets the regulate-

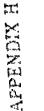
beltizes at of , only resulting the fit at to shou bue suit brannos it briessa en to income then by percent of his 1 200 POLAS OF FIGHT FIRS & & DIOL INbotalumone and set and southing the -natelora singson of tovorolly "not -sivh lived lanoibart-stat an antitanov vicentified by Article 36 of the "Conexperience requirements of ICAO," as Right fulld and lease for sook tebloft. basrobno să lliv stadilitros elif 1001

HTO MI BER HOMBEL D.B.U 63) 7-M 0-99 - TENEN See GIC, DUPINITURINE OF THE SEE (251 Revenus 1891 (abbest 23.9 (1 20) feat to tak nothers, Europan, Bob Hauards Ind , celete to a new continuate without the en-

12961 23 16W MILLE 01 21' 01 24 19310' Wel 25 AON '8888 RAR 16 '99 10 apart of paperna Annie 61 00, 38 PH 1512 Pet, Pet, 1, 1973, 88 EDELL ON SOLL OF PARAMENTARY AND STOCE AND FEATURE AND LEAVE BY AND AL AL 24 PH 19164. OCL. (1300 NO 1176, 21 FH 9286, Aug. 10, 1843, 19

111-50 Designationesh ignites subsets filling

a sang sum nghar saya isnombha na to sails ... els sugnetion to sulsas official a matter where a margare sound suiling an rot transligge as (a)



Ë,≓

400

(3) On a final approach using a VOR, NDB, or comparable approach procedure; and the aircraft—

(i) Has passed the appropriate facility or final approach fix; or

(ii) Where a final approach fix is not specified, has completed the procedure turn and is established inbound toward the airport on the final approach course within the distance prescribed in the procedure; the approach may be continued and a landing made if the pilot finds, upon reaching the authorized MDA or DH, that actual weather conditions are at least equal to the minimums prescribed for the procedure.

(d) The MDA or DH and visibility landing minimums prescribed in Part 97 of this chapter or in the operator's operations specifications are increased by 100 feet and ½ mile res_i ectively, but not to exceed the ceiling and visibility minimums for that airport when used as an alternate airport, for each pilot in command of a turbine-powered airplane who has not served at least 100 hours as pilot in command in that type of airplane.

(e) Each pilot making an IFR takeoff or approach and landing at a military or foreign airport shall comply with a plicable instrument approach procedures and weather minimums prescribed by the authority having jurisdiction over that airport. In addition, no pilot may, at that airport—

(1) Take off under IFR when the visibility is less than 1 mile; or

(2) Make an instrument approach when the visibility is less than % mile.

(f) If takcoff minimums are specified in Part 97 of this chapter for the takeoff airport, no pilot may take off an aircraft under IFR when the weather conditions reported by the facility described in paragraph (a)(1) of this section are less than the takeoff minimums specified for the takeoff airport in Part 97 or in the certificate holder's operations specifications.

(g) Except as provided in paragraph (h) of this section, if takeoff minimums are not prescribed in Part 97 of this chapter for the takeoff airport, no pilot may take off an aircraft under LFR when the weather conditions reported by the facility described in paragraph (a)(1) of this section are system.

less than that prescribed in Part 91 of this chapter or in the certificate holder's operations specifications.

(h) At airports where straight in in strument approach procedures are authorized, a pilot may take oil an aircraft under IFR when the weath r conditions reported by the facility described in paragraph (a)(1) of this section are equal to or better than the lowest straight-in landing minimum, unless otherwise restricted, if-

(1) The wind direction and velocity at the time of takeoff and such that a straight-in instrument approach can be made to the runway a rved by the instrument approach;

(2) The associated ground facilities upon which the landing sainimums are predicated and the related airborne equipment are in normal operation, and

(3) The certificate holder has been approved for such operations.

\$ 135.227 Icing conditions: Operating linstations.

(a) No pilot may take off an aircraft that has—

(1) Frost, snow, or ice adhering to any rotor blade, proveller, windshield, or powerplant installation, or to an airspeed, altimeter, rate of climt, or flight attitude instrument system;

(2) Snow or ice adhering to the wings or stabilizing or control curfaces; or

(3) Any frost adhering to the wiss. or stabilizing or control surfaces. unless that frost has been polished to make it smooth.

(b) Except for an airplane that has ice protection provisions that meet section 34 of Appendix A, or those for transport cate ory airplane type cert floation, no pilot may fly-

(1) Under IFR into known or forcast light or moderate icing conditions or

(2) Under VFR into known light or moderate icing conditions; unless the aircraft has functioning delcing or anti-icing equipment protecting such rotor blade, propeller, windshield wing, stabilizing or control surfare and each airspeed, altimeter, rate of climb, or flight attitude instrument system.

falors Aviation Administration, DOT

(c) Except for an airplane that has see protection provisions that meet section 34 of Appendix A. or those for transport category airplane type certification, no pilot may fly an aircraft into known or forecast severe long conditions.

(d) If current weather reports and briefing information relied upon by the pilot in command indicate that the forerast icing condition that would otherwise prohibit the flight will not be encountered during the flight berause of changed weather conditions ince the forecast, the restrictions in paragraphs (b) and (c) of this section based on forecast conditions do not apply.

1135.329 Airport requirements.

(a) No certificate holder may use any airport unless it is adequate for the proposed operation, considering such items as size, surface, obstructions, and lighting.

(b) No pilot of an aircraft carrying passengers at night may take off from, or land on, an airport unless-

(1) That pilot has determined the sind direction from an illuminated sind direction indicator or local ground communications or, in the case of takeoff, that pilot's personal observations; and

(3) The limits of the area to be used for landing or (alcost) are clearly shown--

 ii) For airplanes, by boundary or maway marker lights;

(II) For helicopters, by boundary or runway marker lights or reflective materiat.

(c) For the purpose of paragraph (h) of this section, if the area to be used for takeoff or landing is marked by flare pots or lanterns, their use must be approved by the Administrator.

Subpart 8—Flight Crawmomber Requirements

1135.241 Applicability.

This subpart prescribes the flight treamember requirements for opersilons under this part.

\$ 135.243 Phot in command qualifications.

\$ 235.243

(a) No certificate holder may use a person, hor may any person serve, as pilot in command in passenger-carrying operations of a turbojet airplane, of an alrplane having a passenger seating configuration, excluding any pilot seat, of 10 seats or more, or a multipane being operated by the "Commuter Air Carrier" (as defined in Part 298 of this title), unless that person holds an airline transport pilot certificate with appropriate category and class ratings and, if required, an appropriate type rating for that airplane.

(b) Except as provided in paragraph (a) of this section, no certificate holder may use a person, nor may any person serve, as pilot in command of an aircraft under VFR unless that person-

(1) Holds at least a commercial pilot certificate with appropriate category and class ratings and, if required, an appropriate type rating for that aircraft; and

(2) Has had at least 500 hours time as a pilot, including at least 100 hours of cross-country flight time, at least 35 hours of which were at night; and

(3) For an airplane, holds an instrument rating or an airline transport pilot certificate with an airplane category rating; or

(4) For helicopter operations conducted VFR over-the-top, holds a helicopter instrument rating, or an airline transport pilot certificate with a category and class rating for that aircraft, not lynited to VFR.

(c) Except as provided in paragraph (a) of this section, no vertificate holder may use a person, nor may any person serve, as pilot in command of an aircraft under IFR unless that person----

(1) Holds at least a commercial pilot certificate with appropriate category and class ratings and, if required, an appropriate type rating for that aircraft and

(2) Has had at least 1,200 hours of flight time as a pilot, including 500 hours of cross country flight time, 160 hours of night flight time, and 75 hours of actual or simulated instru-



14 CFR Ch. 1 (1-1-86 Edition)

haragraph; selling and visibility required in the may be conducted under VFR with the thill sets stability indicate the filth

tion to the contrary, and certificate does not contain any limit. strument rating, provided the pilots with an airplane rating without an h holds a commercial pilot certifican 250 nautical miles for a pilot who and a sob notsetting a solution does not exceed the certificate holder's base of epermon tright does to sometable of t (b)

erations specifications. are listed in the certificate holder's op Fight Stendards district office and proved by the certificate-holding FAA (7) The areas to be flown are ap

11881 ,11 anut ,17605 579 br ,81-861 ,3bmA 43 FR 49976, Oct 26, 1078, as amended by (DOC: NO. 16097, 43 FTR 46783, Oct. 10, 1914

8 136.244 Operating experience.

make and basic model of alreia. I to be tollowing operating experience in each and in that crewmember position the through faborn plead bing again Jaill testgradion as pilot in command, on or nord person has completed, prior to passecretiving operations, univer a (shit sid) to 5.865 and beaties as) operated by a Commuter Air Cartin through the to brighter of an alread any person, not may any person sent (a) No certificate holder may us

(2) Alteralt multlengine, recipiocal (1) Alteralt, aingle engine-10 hours uwoli

(3) Alteralt multiengine, turbur istuori di-bareworg-anigna uni

4. Alrpiane, turbolet-powered-2 engine-powered-20 hours.

tience, each person must comply with (b) In acquiring the operating with .atiion

klons for the operating experience crewinember position. Approved plot the training for the aircraft and tion of the appropriate ground and be acquired after satisfactory compi-(I) The operating experience mu-:SHMOHOI PUL

(S) The experience must be acquire must be included in the certifican

tions or those of other persons competer carrying operations under this pur in flight during commuter passifi

13115

(c) Sections 135.267 and 135.269

(g) YuA office operation under this

readily available to the general public,

is obcura survertised of otherwise made

includes dates of the es (or poth), and

one route between two or more points,

live round trips per week on at least

lensi in er-vos doine which cov.rs at least

-duq a fillw sonabrossa of belence

passenger-carrying operations that are

passenger-carrying operations" means

within the state of Alaska, "Scheduled

Alelos beloudes chose conducted solely

(b) Section 135.365 applies to:

avoitot sa traq aint tehne betoub

straugus ander this subpart.

.villdabligeA [http://wille

etallwheel strplane.

10961 '01 AM

310808

10011008

RELAG

(1) Scheduled passenger-carrying op-

-go lis of solidge 582,361 nolfood (a)

-nos enoitaisdo tol adminitudas last

bus enoitationil auth tright editorend

Sections 135.263 (hrough 135.271

SOURCE DOCKET No. 33634, 60 FR 29330,

-anupan tean one energently sour

in yose flut a of shear of taum anibual

made in a tailwheel amplane and each

wheel airplane, each takeoil must be

of this section, if the alrerait is a tail.

somply with paragraph (g)(1) of this

staph (a)(2) of this section need not

A person who complies with pars-

os al norred tant data in which that person is to

and, if a type rating is required, of the

shern (contamity the art in borlatt

ending I hour before suncise (as pub-

192.261 0

(a) for the purpose of paragraph (a)

craft of the same category and class istor of the flight controls in an eitpricial during proving flights or ferry -uditasm stor set the borrod astituout it bestuppe sometred in the synthest south bus shoots to find the trad stud reduce to the state of the part, part, part, previoualy used by the certificate ton therewer, in the case of an aircraft not

10110 1000 beilikeup a to noisivisiun en a qualified provides of a pilot in community erating experience while performing (3) Each person must acquire the op-

the hours of operating experi-

Dec. No. 20011, 45 FR 7541, Feb. 4, 1980, As

ments of Part 61 of this chapter. real fostenment experience requireand the the person must meet the and an instrument rating. For Ilight propriate calegory and class ralings ommercial pilot certificate with apa lassi in shion norreq isn't restar stored in command of an alrerati retson, nor may any person serve, as b, no certificate holder ragy use any rin Except as provided in paragraph

វងីប]រនរ appropriate aircraft category and class manercial pilot certificate with an a tagel to even thus must have at least a ropies operated under VFR, other (b) A second in command of a fiell-

16101 'L ANDA 'WELSE HA MI

-za moooli amotinofillaup toliq riskett

(a) No certificate holder may use

to solaluquasm slos sits as symbols. 11) Made three takeofts and three -sad noered tant, symb 00 aniberron has and nicitive lassion aroansage with a pliot in command of an alreratt car-

ming is required, of the same type in same category and class and, II a cype าแอนเ -pueurs nonuclineads suchasido ensuid -orque na entado bna 862,661 à fisiw burt, it the operator elects to comply

whenling I from after sunset and usiely within the State of Alaska, perion and to en" operation conducted scheduled passenger-carrying oper-

toolland Sur

were in secual flight; and ment time at least 50 hours of which tent to supply weather observations it

SOLY FALING: OF pilot certificate with an airplane cate. prodemant anilities on an eletime transport (3) For an airplane, holds an instru-

REA OI DOMMIN JOH sory and class rating for that alrerait, renerort pilot certificate with a cate. ter instrument rating, or an airline (4) For a helicopter, holds a helicop-

-usin yiggs for soon (d) Paragraph (b)(3) of this section

"The aircraft used is a single re-

ing with the beginning of the report-\$20,000 over the 12 months commenc-JULY 1-DECOMPER 31) to be in excess of bottlug period (January 1-June 30; et the beginning of any semiannual re-Service having total amount estimated tracts with the United States Postal mail by air under a contract or conperformed, and does not transport between which the round trips are between two or more points and places ties live or more round trips a week published then schedule which speciconduct any operation pursuant to a (2) The certificate holder does not consignia berewog-enigne-guitaecoude

--- 3861 nworls stat 11 , 950110 mined by the Filght Standards district tions, is an isolated area, as deterrincare noider's operations specifica-(3) The area, as specified in the cer-

DUR '9AD navigational aids are largely inclice. in the area is by pilotage, since radio nollagivan to anasm vraming siff (1)

the recton in the area is by air; (II) The primary means of transpor-

sona onners e usur assi jon Villdisiv bna jesi 000,1 nadi day VPR with a celling of not least (4) Each flight is conducted under

inand may use that pilot's observaare not available, the pilot in comruge if weather reports and toreeals of not less than 3 statute miles, except villdisiv bna 1991 000,1 nadl 2891 ton lo anties a dilve HAV rebuild a celling of the destination the flight may be connumber after the planned arrival at the planned departure and ending 30 that for the period commencing with any combination of them, indicate (b) Weather reports or forecasts, or



ายอเมอแก the may be used to meet this re-

AND TO THE PLANE OF THE PLANE tol anibust bus Hoskel isnothby and to nother the substitution of one W percent of the hours required by man assi ton ot becubet se yam man

amonded by Amdt. 135-8, 45 FR 80461, Dec.

estimate brammos ni bross? 313.2111

iny person, nor may any person serve,

ont to Herotie in an alteration the

poirso operation during the period to serve; or al norred Jad's derve; or a jou si janj noljanogo vna oj vidda

Х

APPENDIX

APPENDIX I

NTSB RECOMMENDATIONS RESULTING FROM COMMUTER ACCIDENTS

As a result of its analysis of accidents involving Air Taxi Operations between the years 1964 and 1968, the Safety Board recommended to the Federal Aviation Administration that:

A-70-31

(1) A comprehensive review be made of the Federal Aviation Regulations, Part 135, Subpart D, pertaining to pilot-in-command qualifications with a view toward specifying pilot-in-command time in type requirements; and (2) the Administrator's staff meet with representatives of our Bureau of Aviation Safety to discuss in depth this air accident study to determine what additional analyses would prove most fruitful in increasing safety in air taxi operations, particular areas recommended for further study are certain detailed cause/factors, such as inadequate preflight preparation and/or planning or inadequate maintenance and inspection.

In its response of April 15, 1971, the FAA stated it had amended Part 135 considerably, which included changes to upgrade training requirements, require pilot-incommand aircraft type ratings, and upgrade crew qualifications and operating practices. The Board found that the changes made to Part 135 complied with the intent of this recommendation and it was subsequently classified as "Closed—Acceptable Action."

Following the investigation of an accident involving an Alaska Aeronautical Industries Flight 30, on September 6, 1977, the Safety Board recommended that the FAA:

A-78-37

Revise the surveillance requirements of commuter airlines by FAA inspectors to provide stringent monitoring.

A-78-38

Identify FAA offices responsible for the surveillance of large numbers of air taxi/commuter operators and insure that an adequate number of inspectors are assigned to monitor properly each operator.

A-78-39

Review the flight operations and training manuals of all commuter airlines to insure that the requirements of 14 CFR 135 are met and practiced.

<u>h-18-41</u>

Review the maintenance procedures of air taxi and commuter airlines operators to evaluate the effectiveness of those procedures and to insure adequate company control.





-

A-82-73

Review the training of and the surveillance procedures followed by Federal Aviation Administration inspectors and modify them if necessary to provide increased emphasis on the provisions of 14 CFR Part 135 with regard to occupant safety and safety equipment.

The FAA informed the Board on July 13, 1983, that it had extensively revised and reissued FAA Order 8430.1C, "Inspection and Surveillance Procedures - Air Taxi Operators/Commuter Air Carriers and Commercial Operator. The Safety Board reviewed this order and found that it complied with the Board's intent in Safety Recommendation A-82-73. Safety Recommendation A-82-73 was classified as "Closed--Acceptable Action."



and Brits Manual

į



